#### Port Management (Local Ports) Regulations 2015

#### Port Management Act 1995 (Vic.)

#### Setting aside areas in the Local Port of Port Phillip

The Port Management (Local Ports) Regulations 2015 have been formed under Section 98 of the *Port Management Act 1995* (Vic.).

The Port Management (Local Ports) Regulations 2015, regulation 10 and 12, enable a Port Manager of a local port to make a determination to set aside an area where access and berthing can be permitted, restricted, or prohibited. Regulation 14 provides that the Port Manager may specify certain conditions for the use of the areas under each determination.

Under Section 44C of the *Port Management Act 1995* (Vic.), the Board of Parks Victoria has delegated this power to Regional Directors of Parks Victoria, in an instrument of delegation dated 24 November 2020.

I, Jo Richards, Regional Director Marine and Maritime, Parks Victoria, determine under the Port Management (Local Ports) Regulations 2015 that the areas indicated in the attached table and maps are set aside for the purposes specified or for the prohibition or restriction of activity or access, at the times or periods, and in accordance with the conditions, as indicated.

This determination replaces all previous set-aside determinations of specified activities and access and is in force until amended or revoked.

This determination applies from the date of signing.

#### Signed at Knoxfield

by

Name Jo Richards

Title Regional Director, Marine and Maritime, Parks Victoria

Date: 10/12/2020

Structure(s) (on Crown Allotment)	Regulation and definition	Times and periods		Area(s) set-aside	Additional Conditions (Regulation 14)
Altona Pier (Crown Allotment 2, Section 8, Parish of Truganina)	12(c) Short-term Berthing area	4 hours maximum	-	The western facing length of the lower-landing at the approximate mid-point of the pier  The western facing length of the lower-landing at the head of the pier  The eastern facing length of the lower-landing at the head of the pier	Vessel may be left unattended
	10(1)	T 44 II			
Black Rock Jetty (Crown Allotment 28B, Parish of Moorabbin)	12(b)  Prohibited  Berthing  area	At all times	-	The lengths of the two lower-landings of the jetty	Nil
	10(c)  Access  Prohibited  Area	At all times	1	The entire northern section of the jetty including the head, for length of approximately 50 metres	Nil
	l				
Chinaman's Hat (Unreserved Crown Land within Local Port of Port Phillip)	12(b)  Prohibited  Berthing  Area	At all times	-	The northern haul-out platform of the structure	Nil
Dromana Pier Crown Allotment 2H, Section 1, Parish of Kangerong)	12(c) Short-term Berthing Area	4 hours maximum	-	The north-eastern facing length of the lower-landing at the head of the pier	Vessel may be left unattended

Crown Allotment   12(c)   20   20   20   20   20   20   20   2	Ferguson Pier	12(c)	At all	-	The southern facing length of the pier	Nil
12(c)   30	2160, Parish of Cut-	Permit-only			and an analysis of the second	
Short-term Berthing Area   A	·	•				
Short-term Berthing Area   All hours maximum   - The northern facing length of the pier   Vessel may be left unattended		12(c)	30	-		Loading / unloading area. Vessel
Berthing Area   - The southern facing length of the lower-landing at the head of the pier		Short torm			at the head of the pier	must be attended at all times
12(a)   48 hours   waximum   - The north-western facing length of the pier, between the marina arm and the head of the pier		Berthing	maximam	-		
Frankston Pier (Crown Allotment 1B, Section 7, Parish of Frankston)  Gem Pier (Part of Crown Allotment 2160, Parish of Darwing Berthing Area  Tigon Pier (Part of Crown Allotment 2160, Parish of Berthing Area  Tigon Pier (Part of Crown Allotment 2160, Parish of Melibourne South)  Kerferd Road Pier (Part of Crown Allotment 28B, Short-term Berthing Area  Tigon Pier (Part of Crown Allotment 29B, Section 92, Parish of Melibourne South)  Kerferd Road Pier (Part of Crown Allotment 29B, Section 92, Parish of Melibourne South)  Lagoon Pier (Part of Crown Allotment 2160, Parish of Melibourne South)  Lagoon Pier (Part of Crown Allotment 2160, Parish of Melibourne South)  Lagoon Pier (Part of Crown Allotment 2160, Parish of Melibourne South)  Lagoon Pier (Part of Crown Allotment 2160, Parish of Melibourne South)  Lagoon Pier (Part of Crown Allotment 2160, Parish of Melibourne South)  Lagoon Pier (Part of Crown Allotment 11A, Section 2A, Parish of Melibourne Short-term maximum Short-term		Area			landing at the head of the pier	
Frankston Pier (Crown Allotment 18, Short-term Barthing Area   12(c)   30 minutes Barthing Area   12(c)   4 hours Bar		12(a)		-		Vessel may be left unattended
Frankston Pier (Crown Allotment 1B, Short-term Berthing Area    The north-eastern facing length of the lower-landing adjacent to the head of the pier   The south-western facing length of the lower-landing adjacent to the head of the pier   The north-western facing length of the lower-landing adjacent to the head of the pier   The north-western facing length of the head of the pier   The north-western facing length of the head of the pier   The north-western facing length of the pier and any other wharf connected to the pier, except for any area which has been set-aside which is not permit-only berthing Area    Talcic   Short-term Berthing Area   Talcic   Short-term Berthing Area   The north-western facing length of 30 metres at the head of the pier    Nil			maximum			
Crown Allotment B, Section 7, Parish of Frankston)   Short-term Berthing Area   Short-term Berthing		•				
Crown Allotment B, Section 7, Parish of Frankston)   Short-term Berthing Area   The north-western facing length of the lower-landing adjacent to the head of the pier						
Section 7, Parish of Frankston   Short-term Berthing Area   - The south-western facing length of the lower-landing adjacent to the head of the pier   - The north-western facing length of the head of the pier   - The north-western facing length of the head of the pier   - The north-western facing length of the head of the pier   - The north-western facing length of the head of the pier and any other wharf connected to the pier, except for any area which has been set-aside which is not permit-only   Berthing Area   - A south-eastern facing length of 30 metres at the head of the pier   - A south-eastern facing length of 30 metres at the head of the pier   - A south-eastern facing length of the lower-landing at the head of the pier   - A south-eastern facing length of the lower-landing at the head of the pier   - A south-eastern facing length of the lower-landing at the head of the pier   - A south-eastern facing length of the lower-landing at the head of the pier   - A south-eastern facing length of the lower-landing at the head of the pier   - A south-eastern facing length of the lower-landing at the head of the pier   - A south-eastern facing length of the lower-landing at the head of the pier   - The north-eastern facing length of the lower-landing at the head of the pier   - The north-eastern facing length of the lower-landing at the head of the pier   - The north-western facing length of the lower-landing at the head of the pier   - The north-western facing length of the lower-landing at the head of the pier   - The north-western facing length of the lower-landing at the head of the pier   - The north-western facing length of the lower-landing at the head of the pier   - The north-western facing length of the lower-landing at the head of the pier   - The north-western facing length of the lower-landing at the head of the pier   - The north-western facing length of the lower-landing length of the l		12(c)		-		Vessel may be left unattended
Area   landing adjacent to the head of the pier	Section 7, Parish of	Short-term	maximum			
Gem Pier (Part of Crown Allotment 2160, Parish of Cut-Paw-Paw)  Kerferd Road Pier (Part of Crown Allotment 29B, Section 92, Parish of Melbourne South)  Lagoon Pier (Part of Crown Allotment 29B, Parish of Melbourne South)  Lagoon Pier (Part of Crown Allotment 29B, Parish of Melbourne South)  Lagoon Pier (Part of Crown Allotment 11A, Section 2A, Parish of Melbourne South)  Lagoon Pier (Part of Crown Allotment 11A, Section 2A, Parish of Melbourne Berthing Berthing Area  Lagoon Pier (Part of Crown Allotment 11A, Section 2A, Parish of Melbourne Berthing Berthing Area  Lagoon Pier (Part of Crown Allotment 11A, Section 2A, Parish of Melbourne Berthing Berthing Area  Lagoon Pier (Part of Crown Allotment 11A, Section 2A, Parish of Melbourne Berthing Area  Lagoon Pier (Part of Crown Allotment 11A, Section 2A, Parish of Melbourne Berthing Area  Lagoon Pier (Part of Crown Allotment 11A, Section 2A, Parish of Melbourne Berthing Area  Lagoon Pier (Part of Crown Allotment 11A, Section 2A, Parish of Melbourne Berthing Area  Lagoon Pier (Part of Crown Allotment 11A, Section 2A, Parish of Melbourne Berthing Area  Lagoon Pier (Part of Crown Allotment Berthing Are	Frankston)	•		-		
Crown Allotment 29B, Section 92, Parish of Melbourne South)  Lagoon Pier (Part of Crown Allotment 11A, Section 2A, Parish of Melbourne South)  Lagoon Pier (Part of Crown Allotment 11A, Section 2A, Parish of Melbourne South)  Limes times times which has been set-aside which is not permit-only a which has been set-aside which is not permit-only which has been set-aside which is not permit-only and the permit-only and the permit-only and the head of the pier.  The north-western facing length of the lower-landing at the head of the pier.  The north-western facing length of the lower-landing at the head of the pier.  The north-western facing length of the lower-landing at the head of the pier.				-		
Crown Allotment 29B, Section 92, Parish of Melbourne South)  Lagoon Pier (Part of Crown Allotment 11A, Section 2A, Parish of Melbourne South)  Lagoon Pier (Part of Crown Allotment 11A, Section 2A, Parish of Melbourne South)  Liminatims times times times times which has been set-aside which is not permitationally and such as a						
Permit-only Berthing Area   Permit-only Berthing Area   Permit-only Berthing Area   Which has been set-aside which is not permit-only		12(c)		-		Nil
Area     12(c)   30   minutes   Short-term   Berthing   Area     12(c)   4 hours   Crown Allotment 12h, Section 2A, Parish of Melbourne   Short-term   Berthing   Area     12(c)   4 hours   The north-eastern facing length of the lower-landing at the head of the pier     Vessel may be left unattended   Vessel may be	2160, Parish of Cut-		unies		which has been set-aside which is not permit-	
Kerferd Road Pier (Part of Melbourne South)  Lagoon Pier (Part of Crown Allotment 11A, Section 2A, Parish of Melbourne Berthing 11A, Section 2A, Parish of Melbourne Berthing Parthing 11A, Section 2A, Parish of Melbourne Berthing 11A, Section 2A, Parish of Melbourne Berthing 11A, Section 2B, Parthing 11A, Section 2B, P	raw-raw)	•			Only	
Short-term   Berthing   Area		12(c)		-		
Kerferd Road Pier (Part of Crown Allotment South)   Crown Allotment 29B, Section 92, Parish of Melbourne South)   Crown Allotment 29B, Section 92, Parish of Melbourne South   Crown Allotment 29B, Section 92, Parish of Melbourne South   Crown Allotment 29B, Section 92, Parish of Melbourne South   Crown Allotment 29B, Section 92, Parish of Melbourne   Crown Allotment 29B, Short-term		Short-term			the head of the pier	must be attended at all times
(Part of Crown Allotment 29B, Section 92, Parish of Melbourne South)  Lagoon Pier (Part of Crown Allotment 11A, Section 2A, Parish of Melbourne Berthing Parish of Melbourne Berthing  - Inding at the head of the pier  - A south-eastern facing length of approximately 25 metres at the head of the pier  - The north-eastern facing length of the lower-landing at the head of the pier  - The north-western facing length of the lower-landing at the head of the pier  - The north-western facing length of the lower-landing at the head of the pier						
(Part of Crown Allotment 29B, Section 92, Parish of Melbourne South)  Lagoon Pier (Part of Crown Allotment 11A, Section 2A, Parish of Melbourne Berthing Parish of Melbourne Berthing Parish of Melbourne Berthing  Short-term Berthing Area    Maximum   Ianding at the head of the pier   - A south-eastern facing length of approximately 25 metres at the head of the pier   - The north-eastern facing length of the lower-landing at the head of the pier   - The north-western facing length of the lower-landing at the head of the pier   - The north-western facing length of the lower-landing at the head of the pier   - The north-western facing length of the lower-landing at the head of the pier   - The north-western facing length of the lower-landing length len				1		
Allotment 29B, Section 92, Parish of Melbourne South)  Short-term Berthing Area  - A south-eastern facing length of approximately 25 metres at the head of the pier  Lagoon Pier (Part of Crown Allotment 11A, Section 2A, Parish of Melbourne  Berthing  - A south-eastern facing length of the lower-landing at the head of the pier  - The north-eastern facing length of the lower-landing at the head of the pier  - The north-western facing length of the lower-landing at the lower-landing length of the lower-landing length l		12(c)		-		Vessel may be left unattended
Melbourne South)  Area  approximately 25 metres at the head of the pier  approximately 25 metres at the head of the pier  The north-eastern facing length of the lower-landing at the head of the pier  Yessel may be left unattended landing at the head of the pier  Short-term Berthing  - The north-western facing length of the lower-landing length	Àllotment 29B,		IIIaxIIIIUIII		•	
Lagoon Pier (Part of Crown Allotment 11A, Section 2A, Parish of Melbourne Berthing Pier  The north-eastern facing length of the lower-landing at the head of the pier  The north-western facing length of the lower-landing at the lower-		9		-		
Crown Allotment 11A, Section 2A, Parish of Melbourne  maximum Ianding at the head of the pier  - The north-western facing length of the lower-	,				1.1	
Crown Allotment 11A, Section 2A, Parish of Melbourne  maximum landing at the head of the pier  - The north-western facing length of the lower-						
Parish of Melbourne Berthing - The north-western facing length of the lower-	Crown Allotment			-		Vessel may be left unattended
South Area landing toward the head of the pier	Parish of Melbourne	Berthing		-		
	South)	Area			ianding toward the head of the pier	

Middle Brighton Pier and Breakwater (Crown Allotment 1F3, Parish of Moorabbin)	10(c)  Access  Prohibited  Area	At all times	<ul> <li>All of the pier and breakwater west of a point adjacent to the short-term berthing area at the mid-point of the pier</li> </ul>	Nil
	12(b)  Prohibited  Berthing  Area	At all times	A north-eastern facing length of 30 metres toward the head of the pier and breakwater	Nil
	12(c) Short-term Berthing Area	4 hours maximum	The north-eastern facing length of the landing at the mid-point of the pier	Vessel may be left unattended
Mordialloc Pier (Crown Allotment 12A3, Parish of Lyndhurst)	12(c) Short-term Berthing Area	4 hours maximum	<ul> <li>The north-western facing length of the lower-landing toward the head of the pier</li> <li>The south-eastern facing length of the lower-landing toward the head of the pier</li> </ul>	Vessel may be left unattended

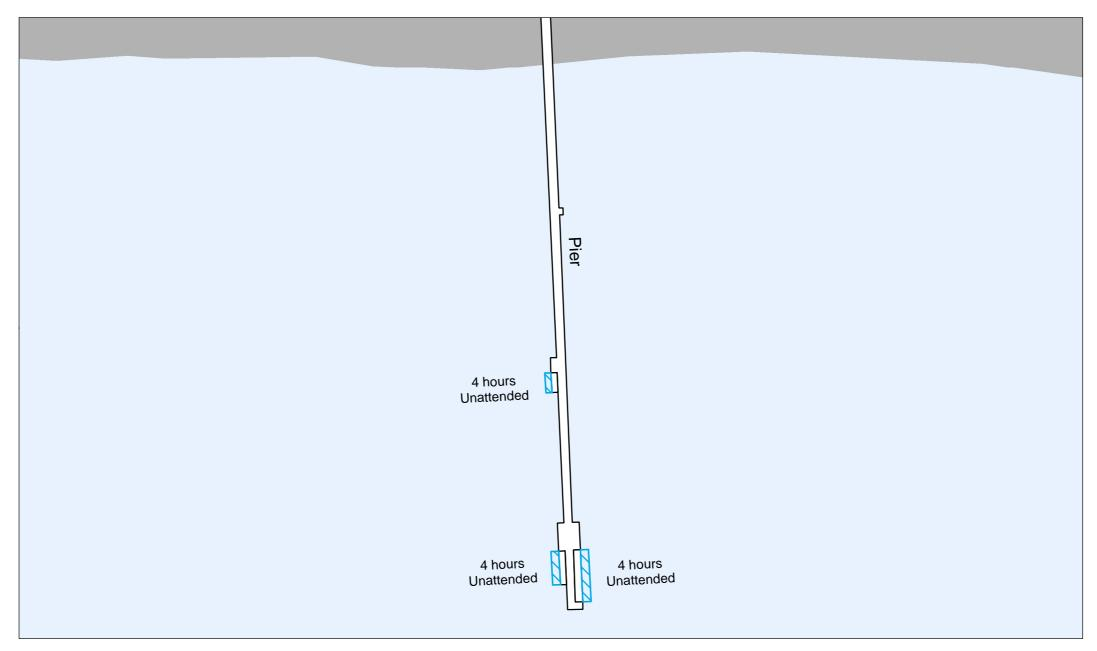
Mornington Pier and Jetty (Crown Allotment 8G, Section 1, Parish of Moorooduc)	12(c)  Permit-only Berthing Area	At all times	<ul> <li>The north-eastern facing length of Morning (Fisherman's) Jetty</li> <li>The south-western facing length of Mornington (Fisherman's) Jetty</li> <li>The initial south-eastern facing section of the Pier for a length of approximately 45 metreeners.</li> <li>The pile berth sites adjacent to the jetty: 01/03</li> </ul>	he es
	12(c) Short-term Berthing Area	30 minutes maximum	<ul> <li>All of the enclosed loading zone section immediately adjacent to the pile berthing a and the pier</li> </ul>	rea Loading / unloading area. Vessel must be attended at all times
	12(c) Short-term Berthing Area	4 hours maximum	The south-eastern facing lower-landing section at the head of the pier for a length approximately 44 metres	Vessel may be left unattended  Berthing is prohibited as to the same effect of Regulation 12(b) of these Regulations in this area, during the specified periods as subject to the conditions of signage erected by the local port manager, with 7 days-notice given to relevant port users displayed at this set-aside area
	12(a) 48-hour Berthing Area	48 hours maximum	<ul> <li>The south-eastern facing landing area at the mid-section of the pier for a length of approximately 52 metres</li> <li>The pile berth sites adjacent to the jetty: 02 04</li> </ul>	

Patterson River Water Frontage and Boat Ramps (Crown Allotment 101B, Parish of Lyndhurst)	12(c) Short-term Berthing Area	30 minutes maximum	<ul> <li>The north-western facing length of the floating landing, to the west of the boat ramps</li> <li>The north-western facing length of wharfing between boat ramp 1 and 2</li> <li>The north-western and north-eastern facing length of wharfing between boat ramp 2 and 3 for a length of approximately 80 metres</li> <li>The north-western facing length of wharfing between boat ramp 3 and 4, up to a line perpendicular to the head of the finger jetty at boat ramp 4</li> </ul>	Loading / unloading area. Vessel must be attended at all times
			- The northern facing length of the finger jetty at boat ramp 4	
	12(b)  Prohibited Berthing Area	At all times	- The north-western facing length of wharfing to the east of the finger jetty at boat ramp 4	Nil
		1		
Point Lonsdale Jetty (Crown Allotment 4B, Parish of Paywit)	12(c)  Permit-only  Berthing  Area	At all times	The northern facing length of the lower- landing at the head of the jetty	Nil
		1		
Portsea Pier (Crown Allotment 146B, Parish of Nepean)	12(c) Short-term Berthing Area	30 minutes maximum	<ul> <li>The northern facing length of the outer-arm of the pier</li> <li>The eastern facing length of the lower-landing at the mid-point of the pier for a length of approximately 21 metres</li> <li>An eastern facing length of the pier between the outer arm and the mid-point lower-landing of the pier</li> </ul>	Loading / unloading area. Vessel must be attended at all times
	12(c) Short-term Berthing Area	4 hours maximum	<ul> <li>The southern facing length of the lower-landing on the outer-arm of the pier</li> <li>A western facing area on the northern section of the pier for a length of 60 metres</li> </ul>	Vessel may be left unattended
	Short-term Berthing		landing on the outer-arm of the pier  - A western facing area on the northern section	Vessel may be left unattended

	12(c) Short-term Berthing Area	4 hours maximum	-	The south-western facing length of the lower- landing on the east of the head of the pier	Vessel may be left unattended
Sorrento Pier (Crown Allotment 77F, Parish of Nepean)	12(c) Short-term Berthing Area	30 minutes maximum	-	The south-western facing length of the lower- landing on the west of the head of the pier  The north-eastern facing length of the head of the pier	Loading / unloading area. Vessel must be attended at all times
	12(b) Prohibited Berthing Area	At all times	-	The lower-landing at the head of the jetty  The western and eastern facing lengths of the finger wharf off the jetty	Nil
Sandringham Jetty and Breakwater (Crown Allotment 21J, Parish of Moorabbin)	10(c)  Access  Prohibited  Area	At all times	-	All areas of the jetty	Nil
	12(c) Permit-only Berthing Area	At all times	-	A western facing length at the head of the pier for approximately 53 metres	Nil
	12(b)  Prohibited  Berthing  Area	At all times	-	The northern facing area at the head of the pier for its length of approximately 36 metres	Nil
Rye Pier (Crown Allotment 4B, Parish of Nepean)	12(c) Short-term Berthing Area	4 hours maximum	-	The eastern facing length of the lower-landing near the head of the pier	Vessel may be left unattended
(Crown Allotment 33A, Section 1, Parish of Wannaeue)	Short-term Berthing Area	maximum	-	Inding at the head of the pier  The north-eastern facing length of the lower-landing at the head of the pier  The north-eastern facing length of lower-landing near the head of the pier	
Rosebud Pier	12(c)	4 hours	-	The south-western facing length of the lower-	Vessel may be left unattended

South Channel Fort (Crown Allotment 71D, Parish of Nepean, Point Nepean National Park)	12(c) Short-term Berthing Area	4 hours maximum	-	The south-western facing length of the lower- landing of the jetty  The inner south-western facing section of the jetty for a length of approximately 20 metres  The north-western facing landing length of the outer-arm of the jetty	Vessel may be left unattended
South Channel Pile Light (Unreserved Crown Land within Local Port of Port Phillip)	12(b)  Prohibited  Berthing  Area	At all times	-	The northern facing area of the structure	Nil
St Kilda Pier and Breakwater (Crown Allotment 22, Section 2X Parish of Melbourne South, and Crown Allotment 2011, Parish of Melbourne South)	12(c) Short-term Berthing Area	30 minutes maximum	-	The northern facing lower-landing at the initial section of the pier for a length of 30 metres  The eastern-facing outer length of the floating pontoon section adjacent to the marina gangway for its length of 31 metres  The following bays of the floating pontoon	Loading / unloading area. Vessel must be attended at all times  Vessel may be left unattended
	Short-term Berthing Area	maximum		section at the end of the pier and adjacent to the marina gangway: bays 01, 02, 03, 04 (western section)	·
	12(a) 48-hour Berthing Area	48 hours maximum	-	The following bays of the floating pontoon at the end of the pier and adjacent to the marina gangway: bays 04 (eastern section), 05, 06, 07	Vessel may be left unattended
St Leonards Jetty and Breakwater (Crown Allotment 45, Section 1, Parish of Paywit)	12(c) Short-term Berthing Area	30 minutes maximum	-	The northern facing length of the lower- landing at the mid-point on the north of the jetty  The western facing length of the lower-landing on the outer-arm of the jetty	Loading / unloading area. Vessel must be attended at all times
	12(c)  Permit-only Berthing Area	At all times	-	The eastern facing length of the centre-arm at the mid-point of the jetty	Nil
Stony Creek Backwash (Crown Allotment 2177, Parish of Cut-Paw- Paw)	10(c)  Prohibited Access Area	At all times	-	The length of the walkway over the inlet of the backwash area	Nil

Swan Bay Jetty (Part of Crown Allotment 17L, Parish of Paywit)	12(c) Short-term Berthing Area	30 minutes maximum	-	The north-eastern facing length of the boat ramp finger jetty	Loading / unloading area. Vessel must be attended at all times
Werribee South Jetty (Crown Allotment 95B, Section D, Parish of Deutgam)	12(c) Short-term Berthing Area	4 hours maximum	-	The whole south-western facing length of the jetty	Vessel may be left unattended
	()	T			
Workshops Pier (Crown Allotment	12(c)	At all times	-	The north-western facing length of the pier	Nil
2169, Parish of Cut- Paw-Paw)	Permit-only Berthing Area		-	The south-eastern facing length of the pier	



### **Altona Pier**

Coordinate System: GCS GDA 1994

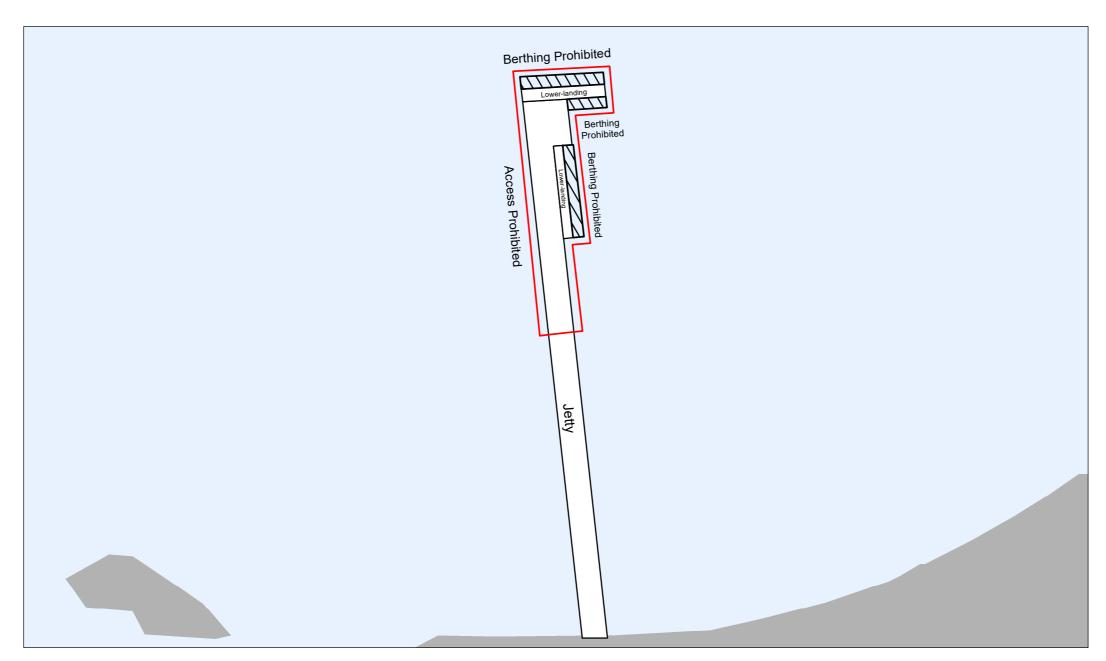












# **Black Rock Jetty**

Coordinate System: GCS GDA 1994 Datum: GDA 1994

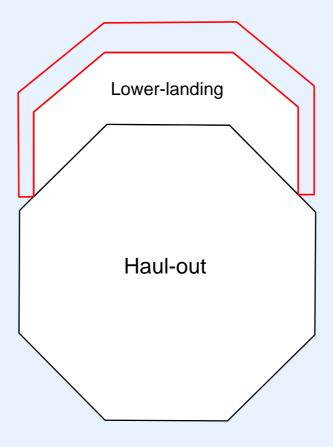








# **Berthing Prohibited**



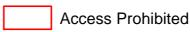
# **Chinamans Hat**

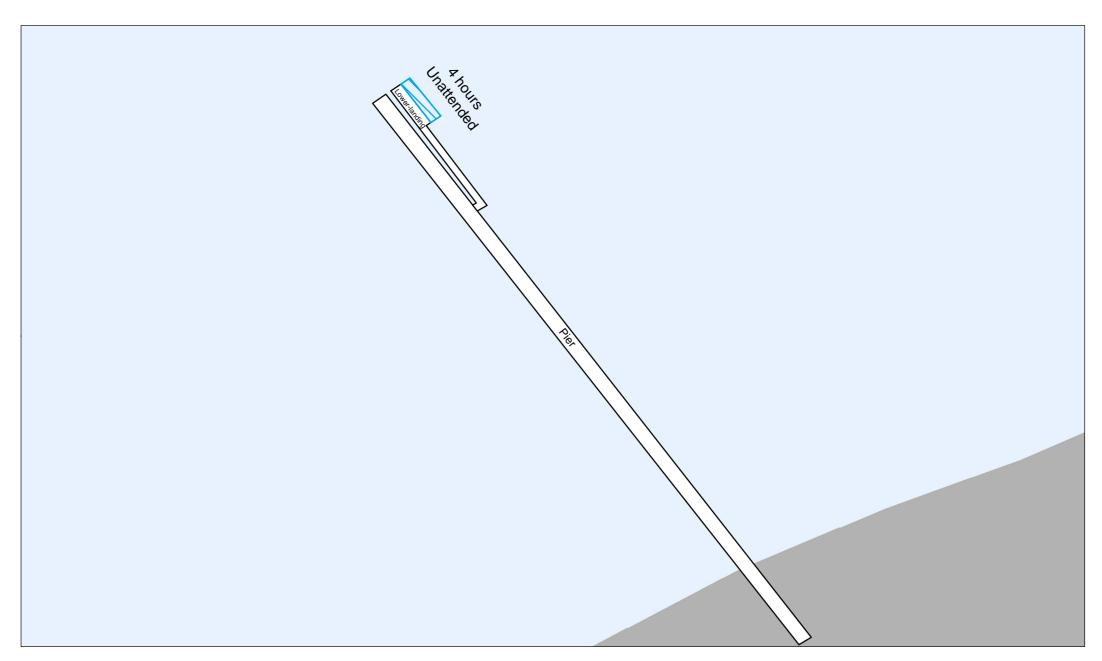
Coordinate System: GCS GDA 1994 Datum: GDA 1994











### **Dromana Pier**

Coordinate System: GCS GDA 1994

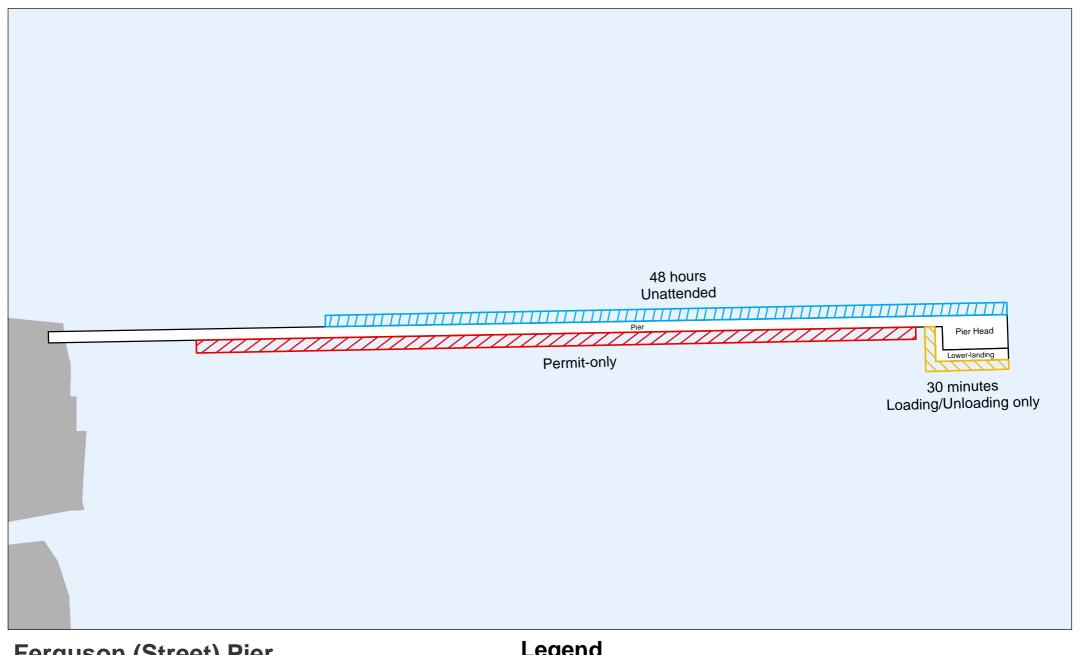












# Ferguson (Street) Pier Coordinate System: GCS GDA 1994 Datum: GDA 1994









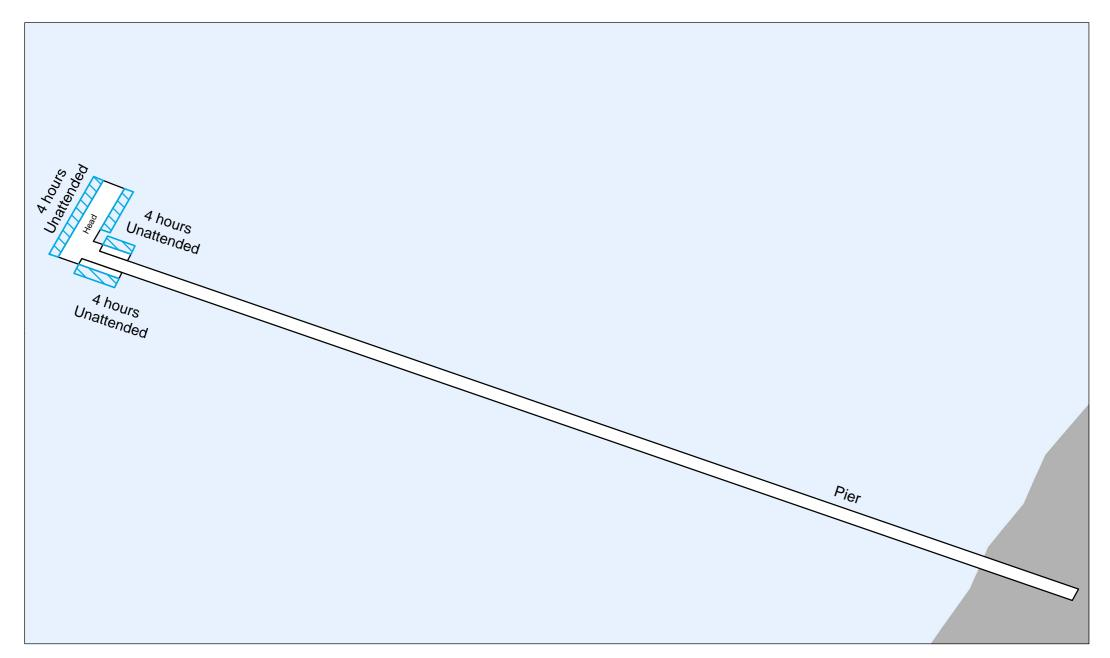
### Legend

Loading Area (30 minutes) 48 hour Berthing Area





Permit Only



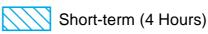
### **Frankston Pier**

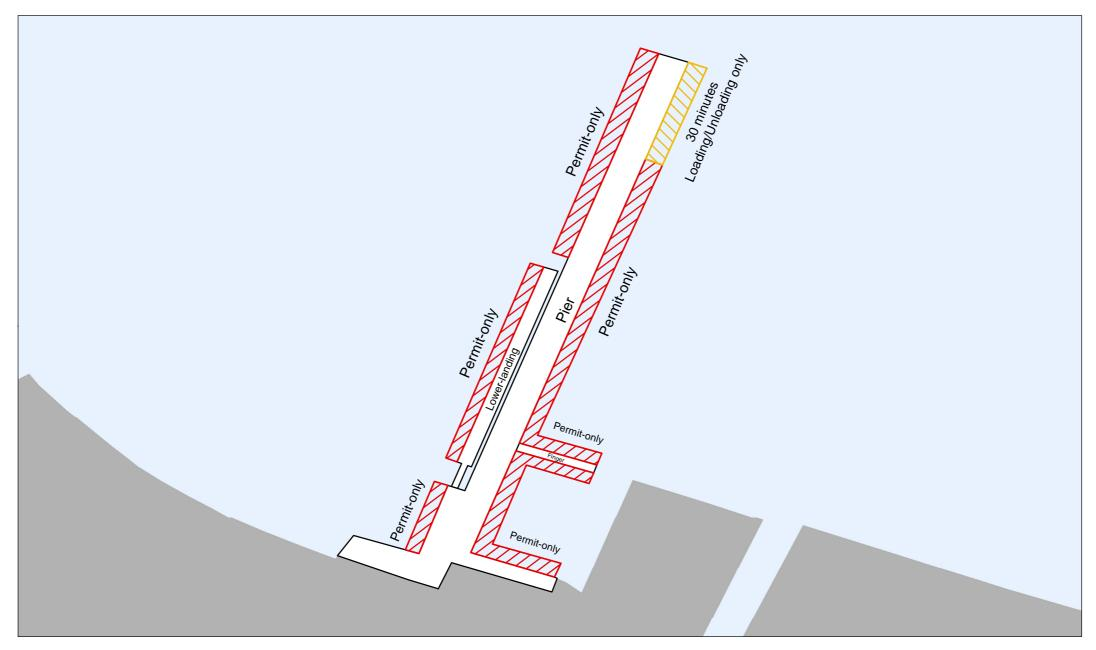
Coordinate System: GCS GDA 1994 Datum: GDA 1994











### **Gem Pier**





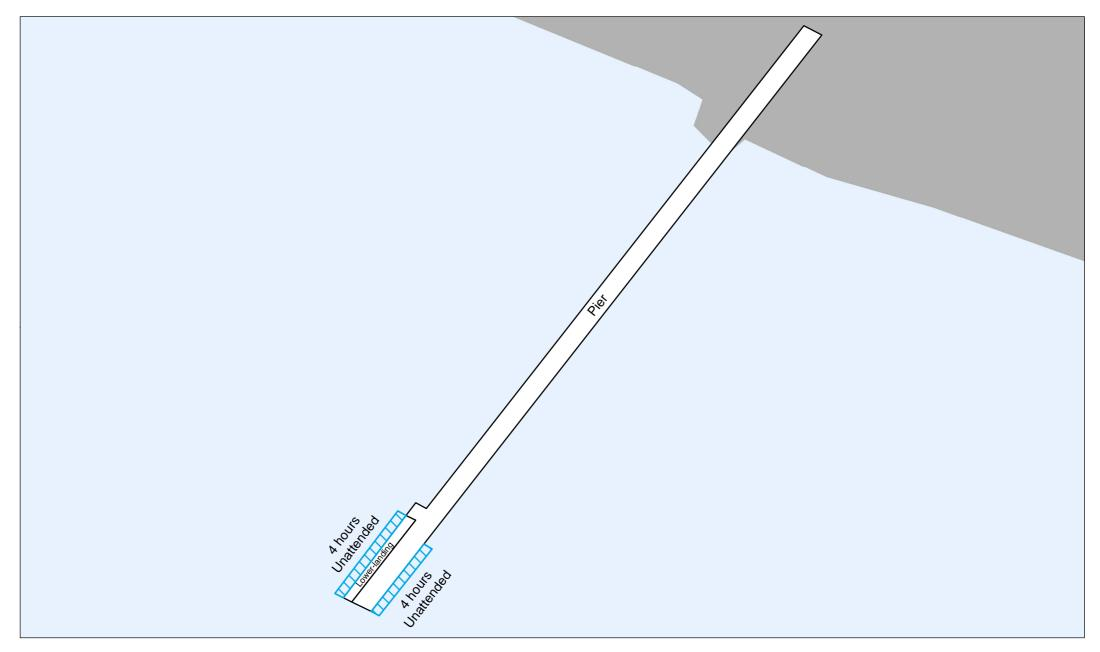












# **Kerferd Road Pier**

Coordinate System: GCS GDA 1994 Datum: GDA 1994

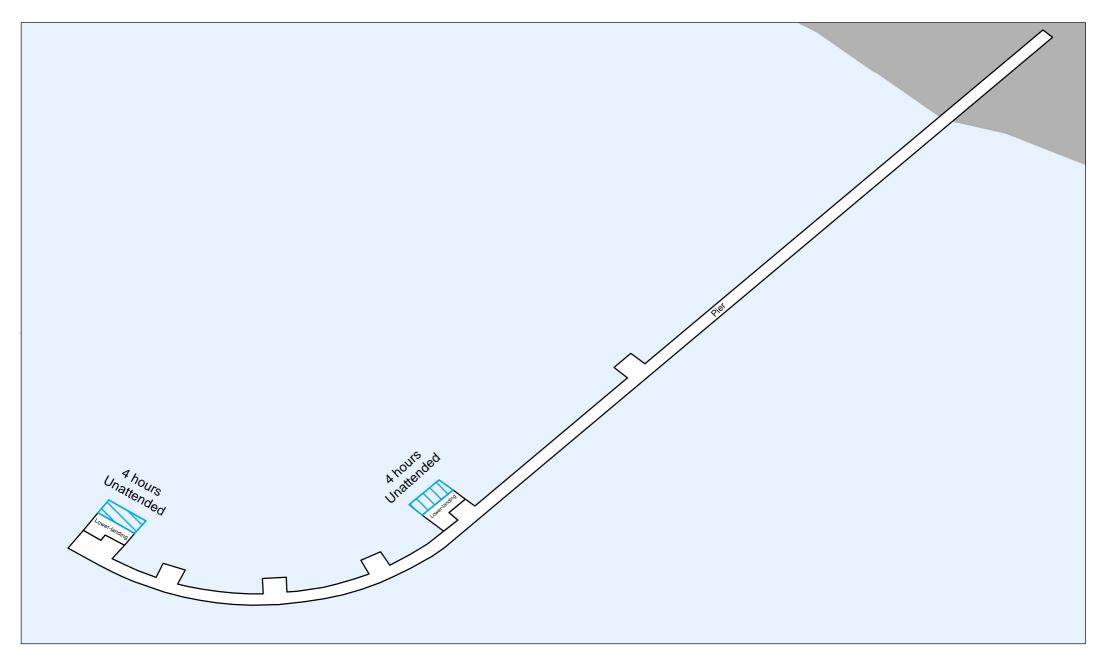












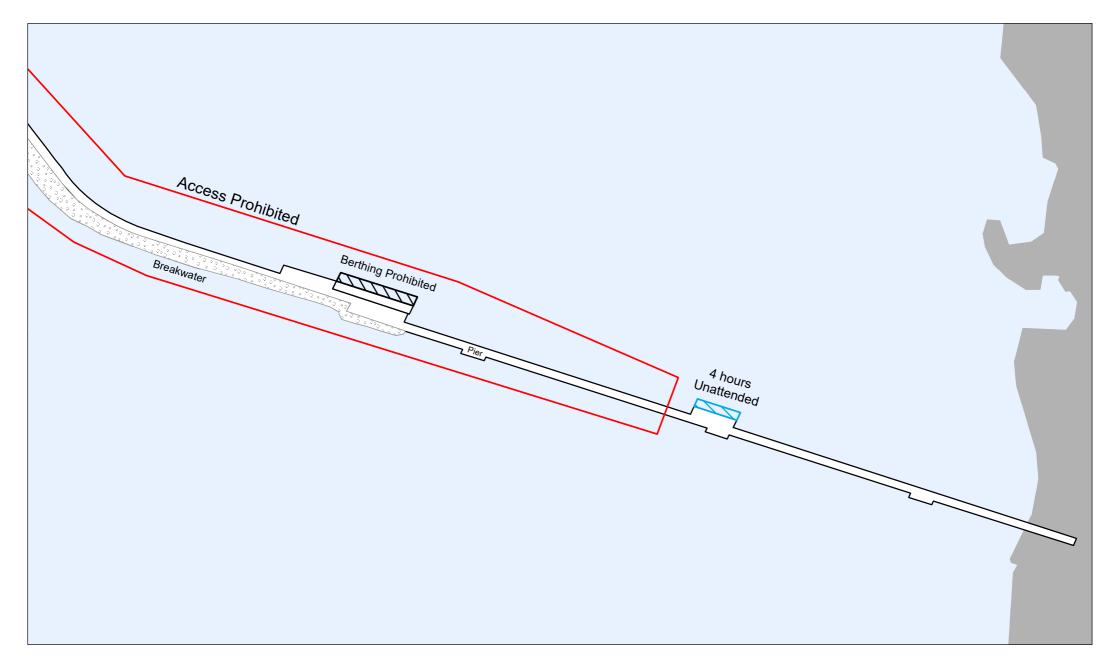
# Lagoon Pier Coordinate System: GCS GDA 1994 Datum: GDA 1994











### Middle Brighton Pier and Breakwater

Coordinate System: GCS GDA 1994 Datum: GDA 1994



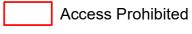


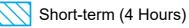


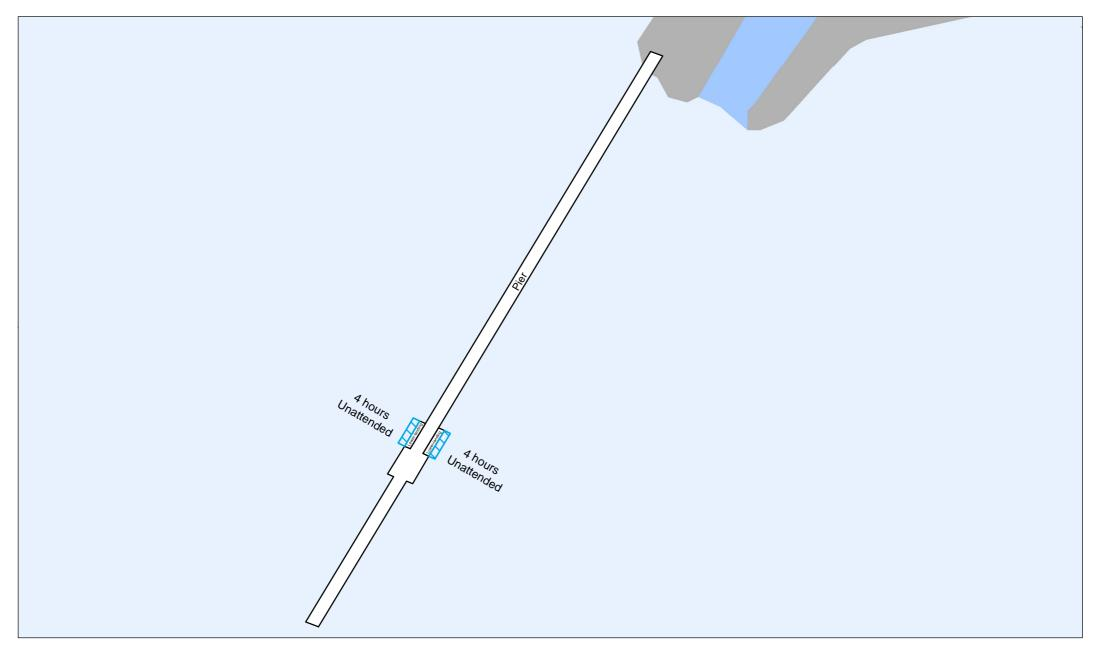


#### Legend

Berthing Prohibited







# **Mordialloc Pier**

Coordinate System: GCS GDA 1994 Datum: GDA 1994

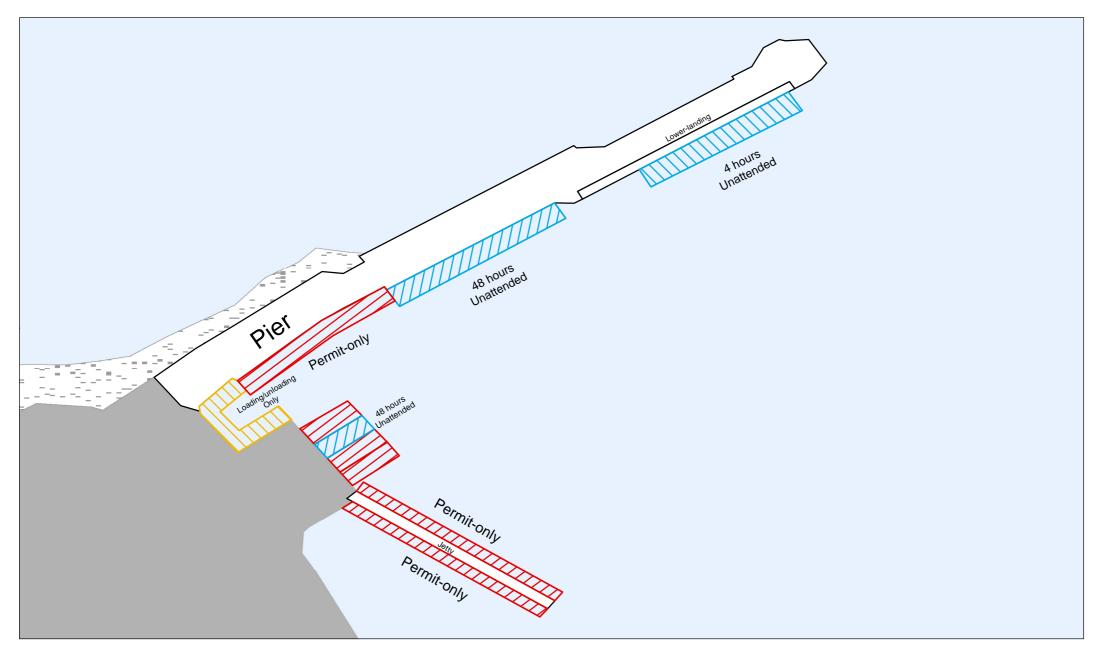












# Mornington Pier and Jetty Coordinate System: GCS GDA 1994 Datum: GDA 1994









### Legend





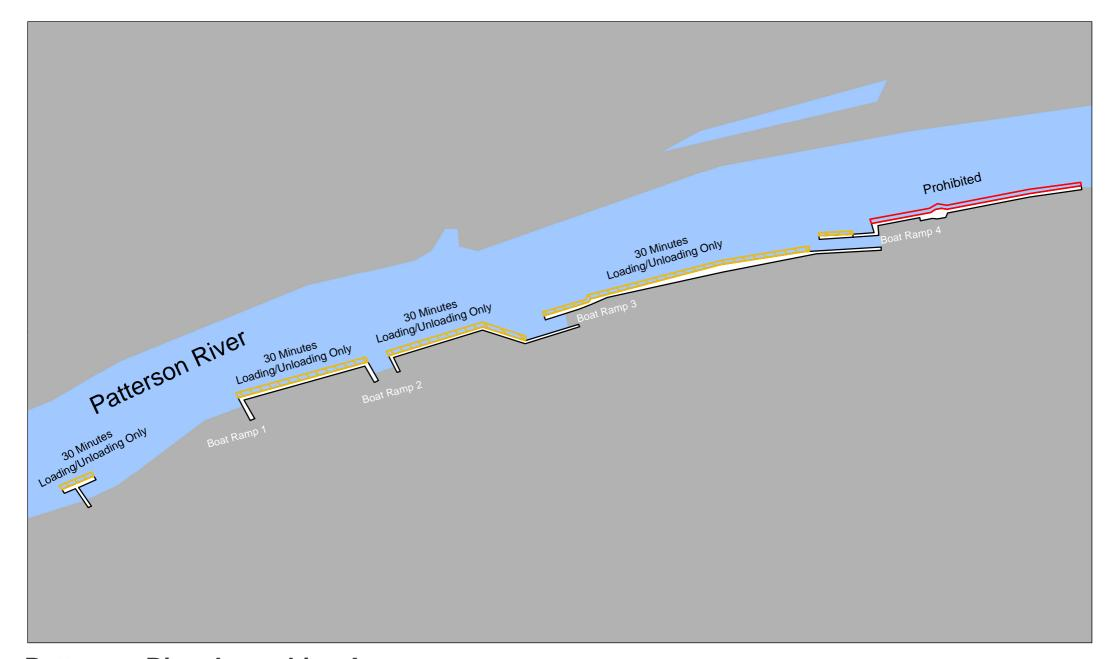
Short-term (4 Hours)



Permit Only



Berthing Area (48 hours)



# **Patterson River Launching Area**









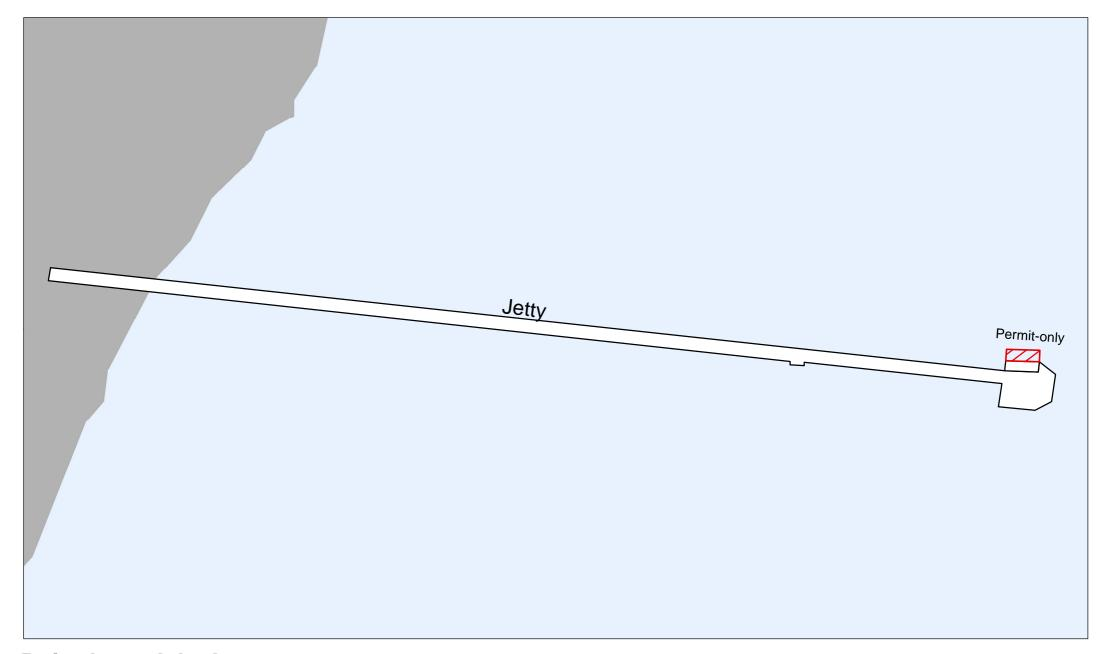
#### Legend



Loading Area (30 minutes)



**Access Prohibited** 



# **Point Lonsdale Jetty**

Datum: GDA 1994

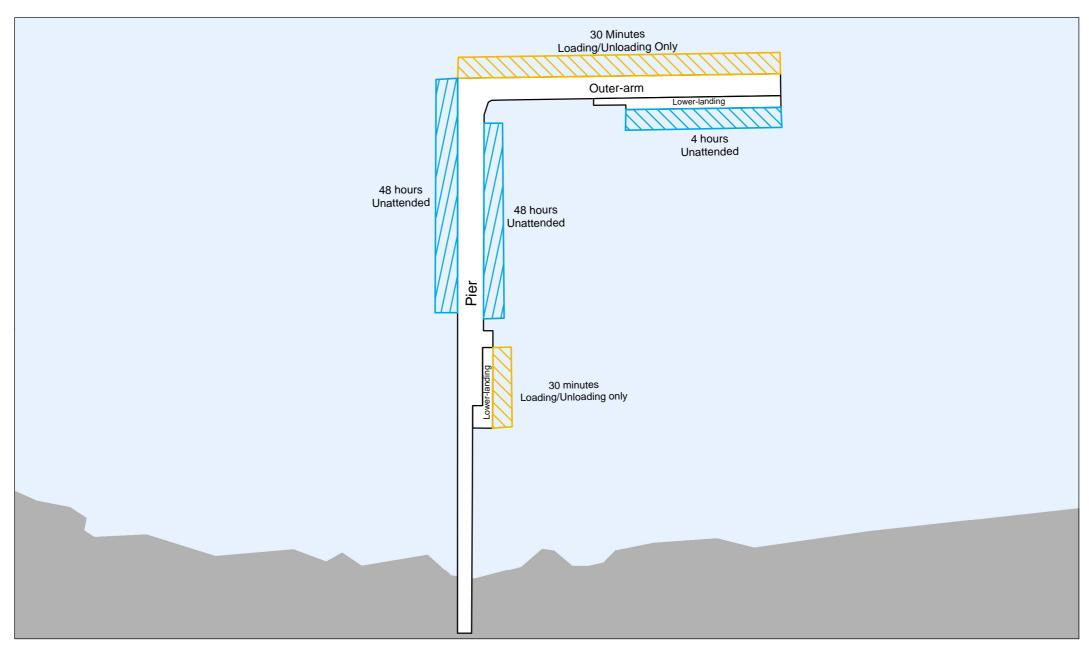






0 4.75 9.5 19





#### **Portsea Pier**

Coordinate System: GCS GDA 1994



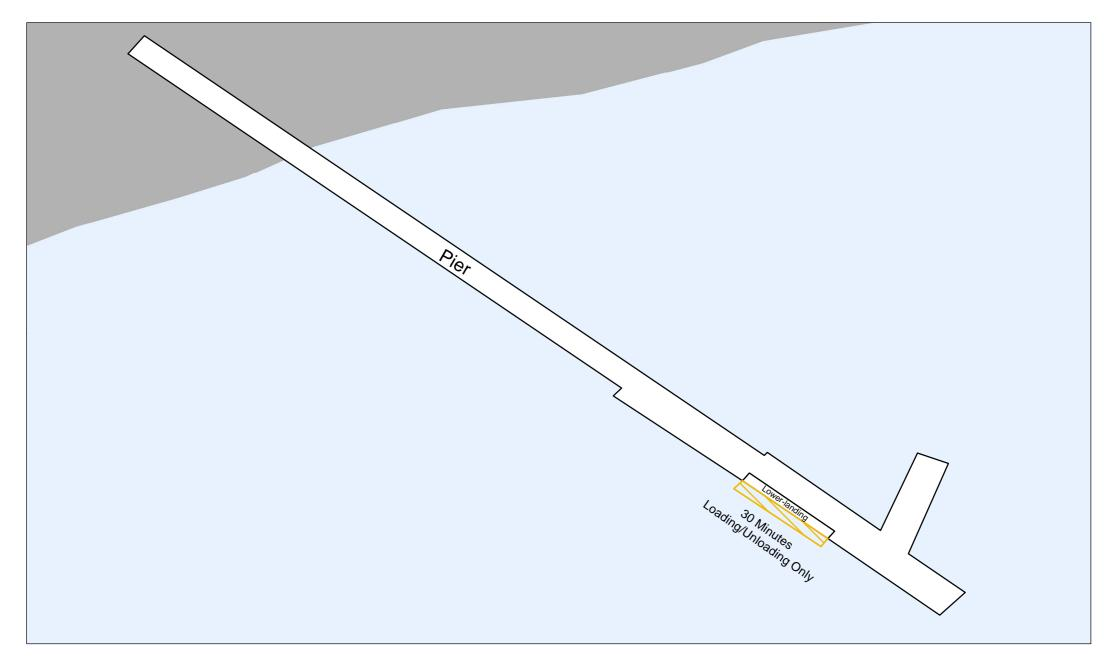




#### Legend

Loading Area (30 minutes) Berthing Area (48 hours)

Short-term (4 Hours)



### **Queenscliff South Pier**

Coordinate System: GCS GDA 1994 Datum: GDA 1994





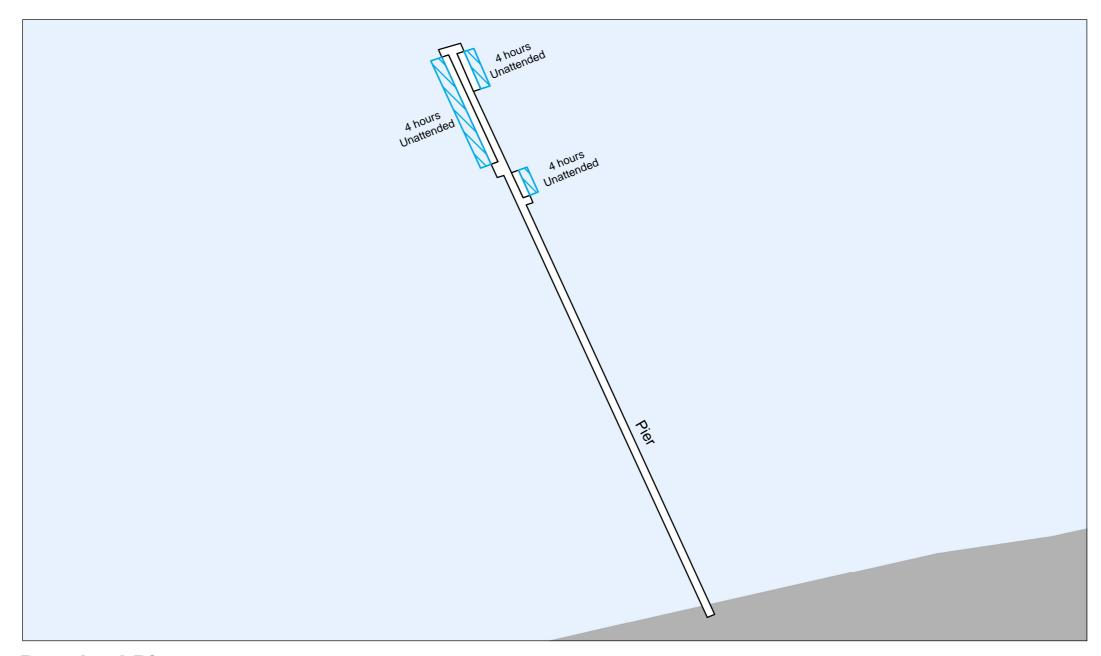




### Legend



Loading Area (30 minutes)



# **Rosebud Pier**

Coordinate System: GCS GDA 1994

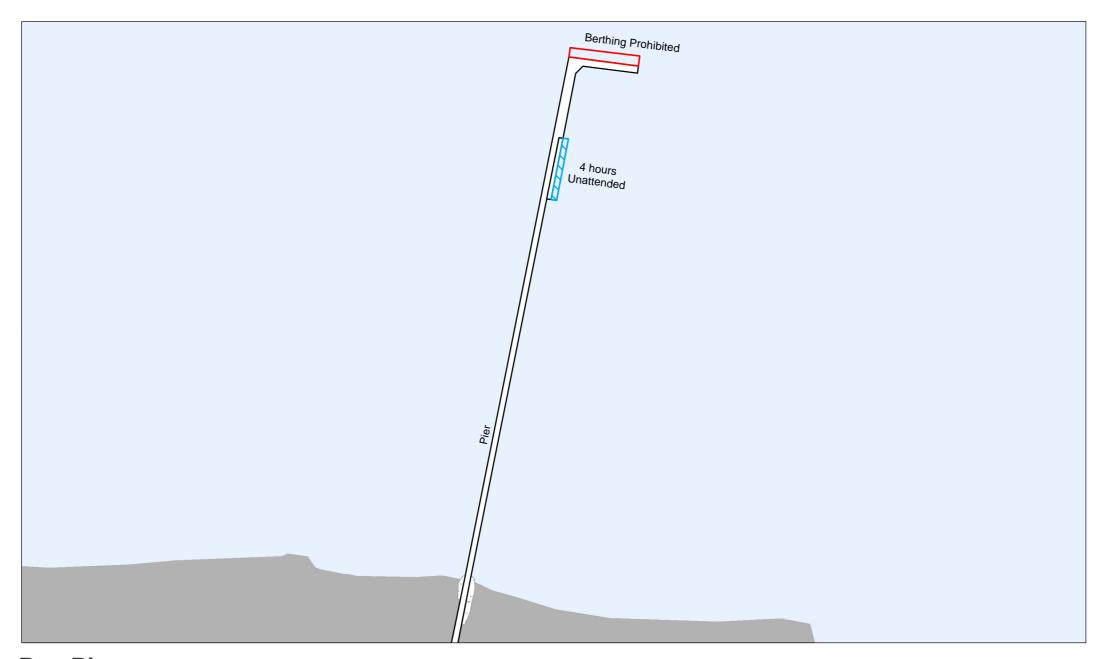












# Rye Pier Coordinate System: GCS GDA 1994 Datum: GDA 1994







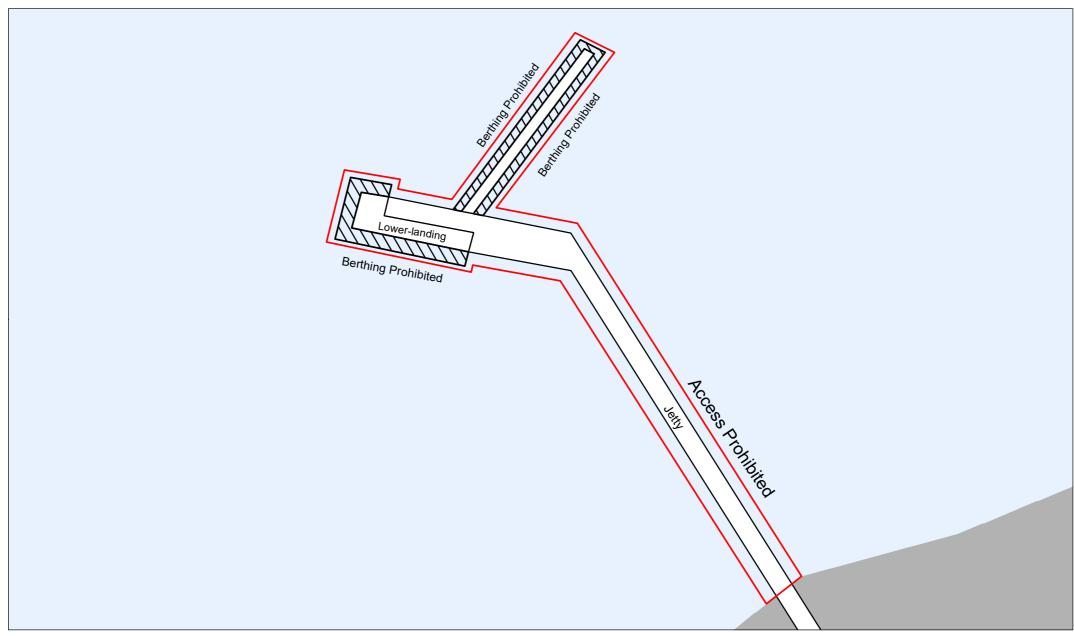
# Legend



Short-term (4 Hours)



Access Prohibited



# **Sandringham Jetty**

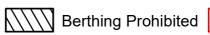






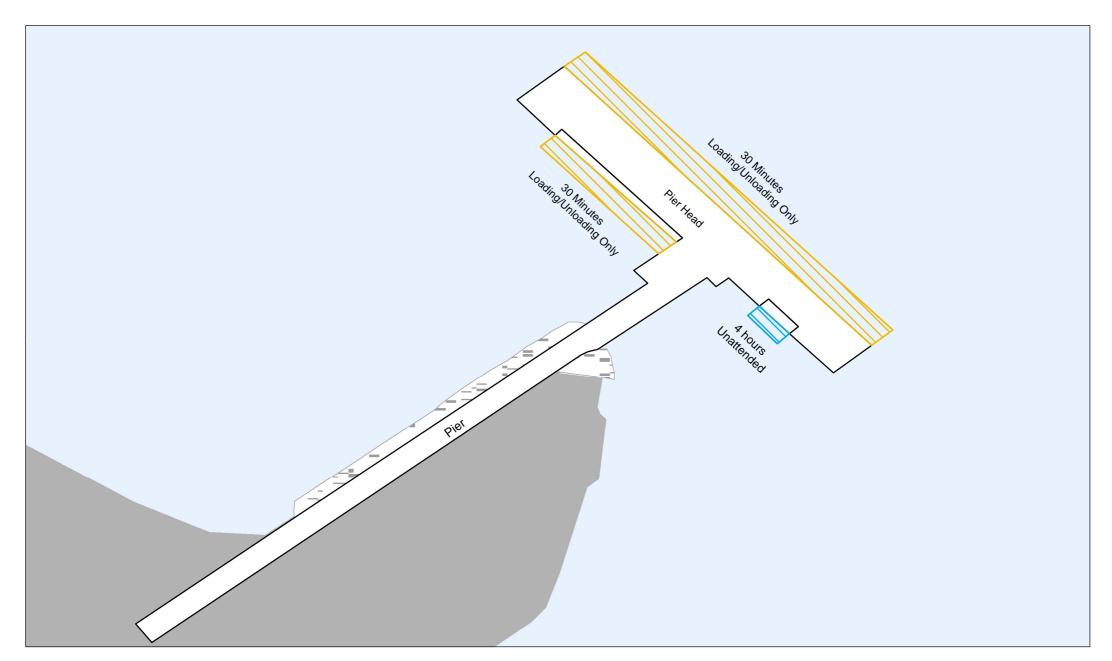


### Legend





Access Prohibited



# **Sorrento Pier**





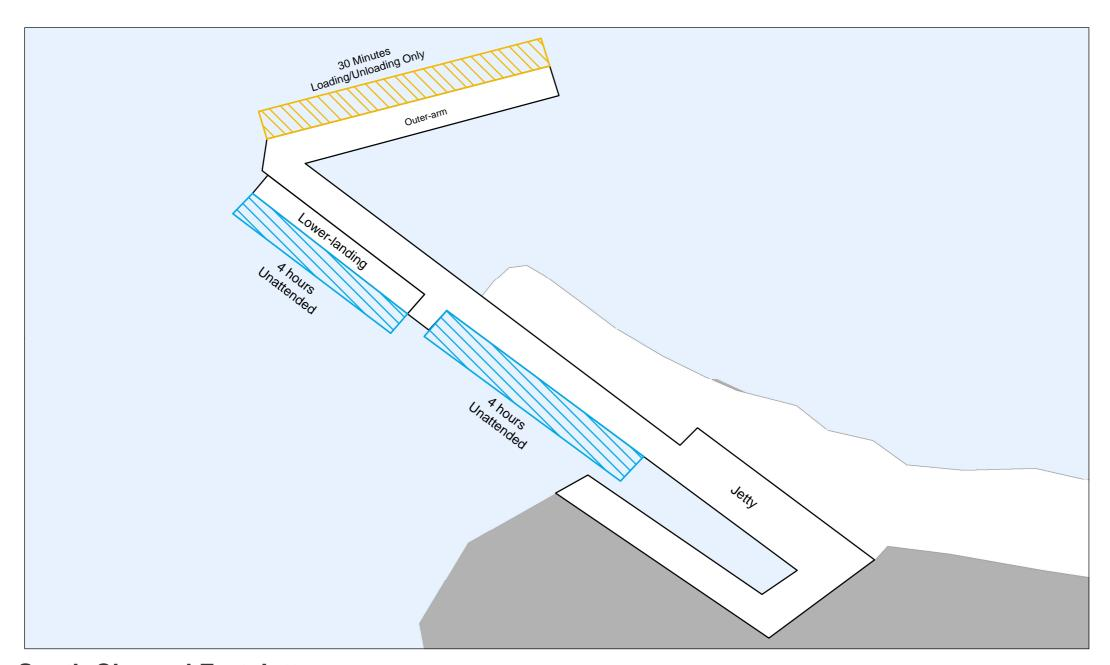


# Legend



Loading Area (30 minutes) Short-term (4 Hours)





# **South Channel Fort Jetty**







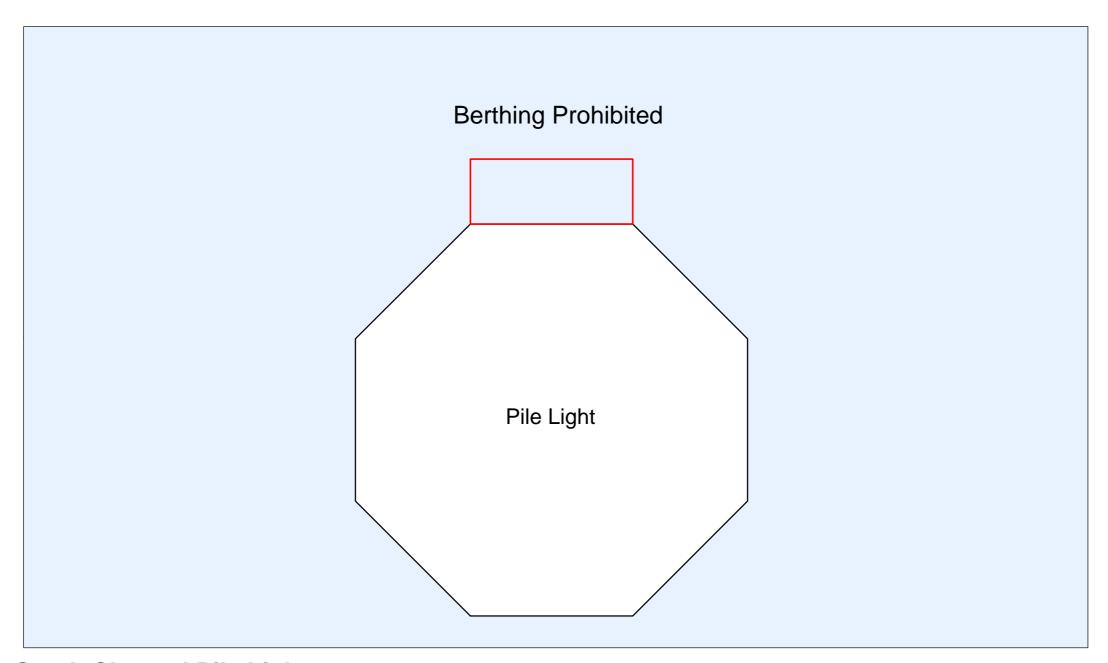


# Legend



Loading Area (30 minutes) Short-term (4 Hours)





# **South Channel Pile Light**

Coordinate System: GCS GDA 1994 Datum: GDA 1994





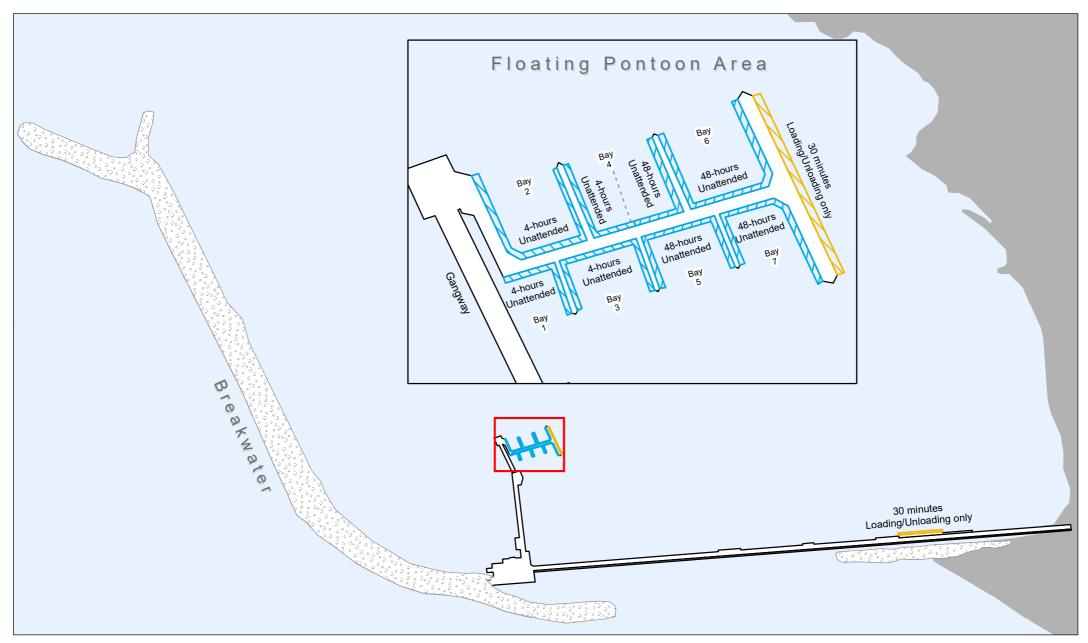




# Legend



Access Prohibited



#### St Kilda Pier and Breakwater









### Legend

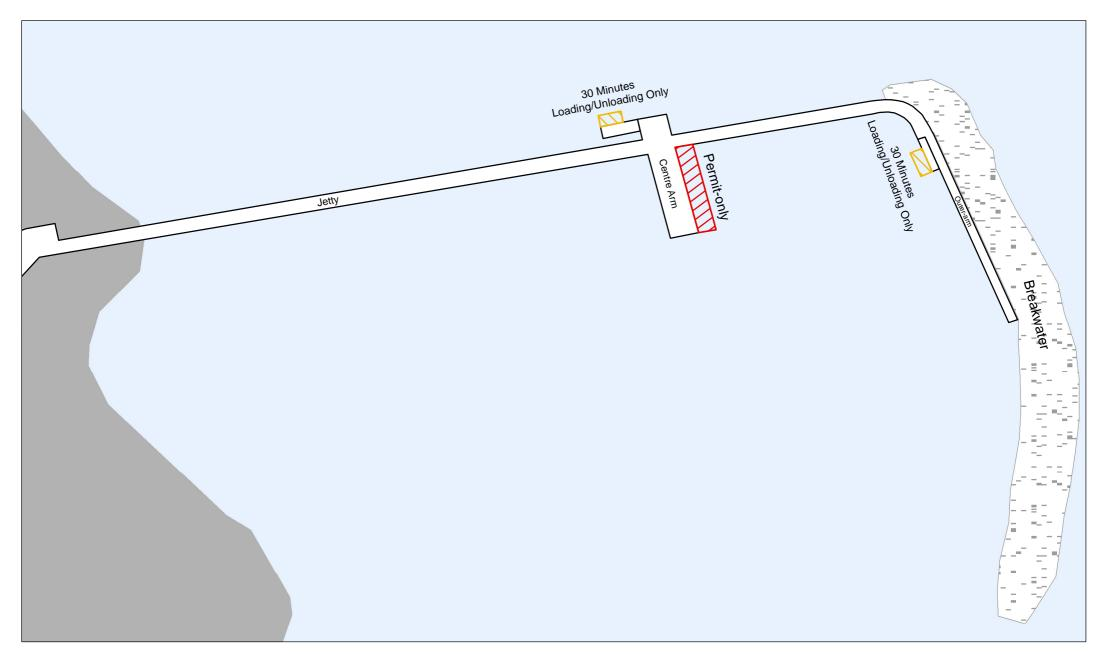




32 of 38



Short-term (4 Hours)



# St Leonards Jetty and Breakwater Coordinate System: GCS GDA 1994 Datum: GDA 1994

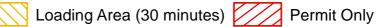
















# **Stony Creek Backwash**

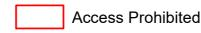
Coordinate System: GCS GDA 1994

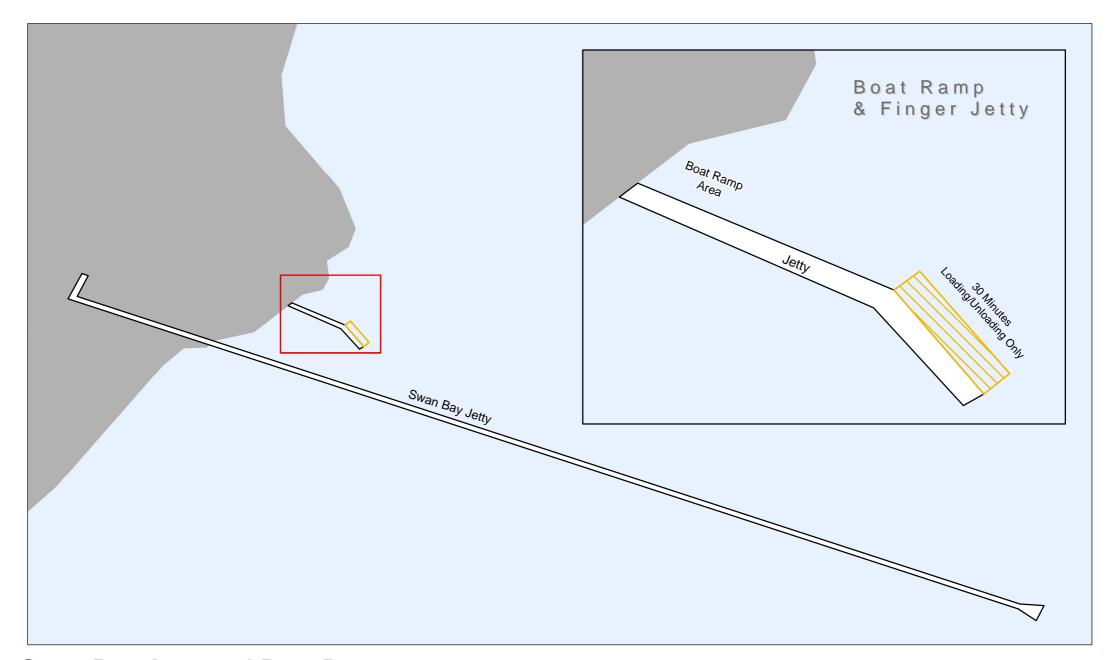












# Swan Bay Jetty and Boat Ramp Coordinate System: GCS GDA 1994 Datum: GDA 1994





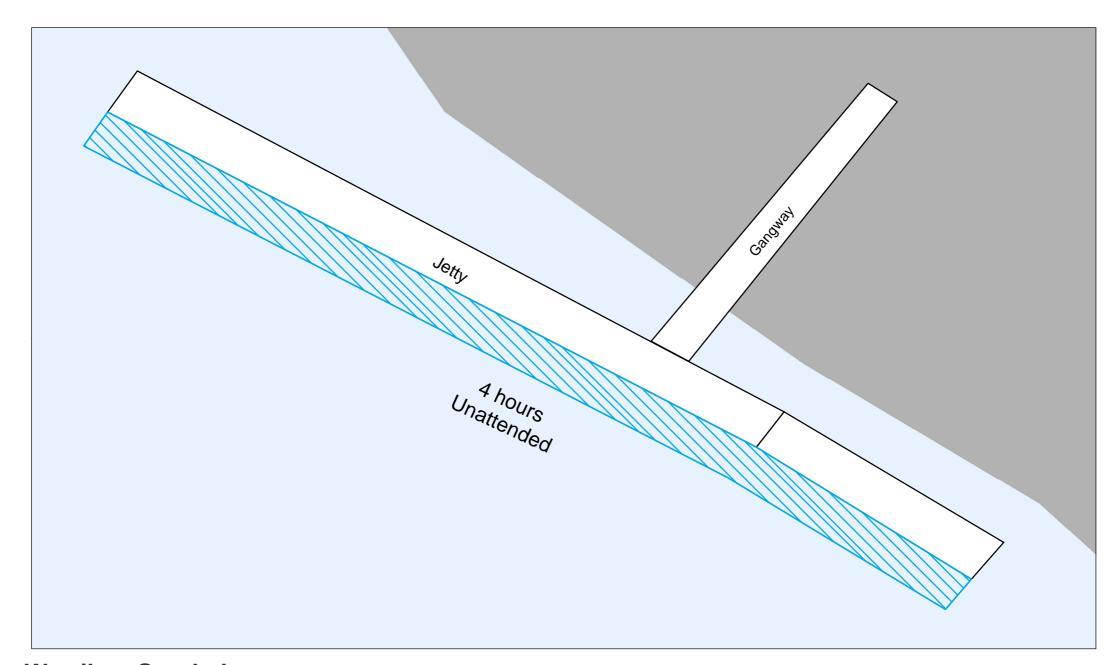




# Legend



Loading Area (30 minutes)



# Werribee South Jetty Coordinate System: GCS GDA 1994 Datum: GDA 1994

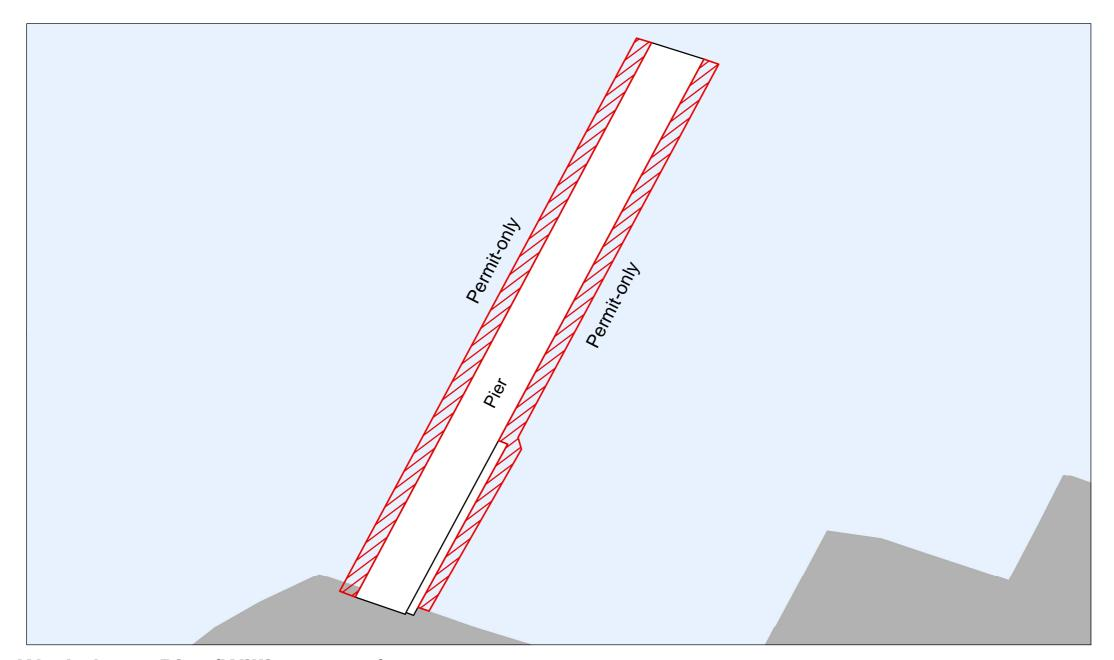












# Workshops Pier (Williamstown) Coordinate System: GCS GDA 1994 Datum: GDA 1994









