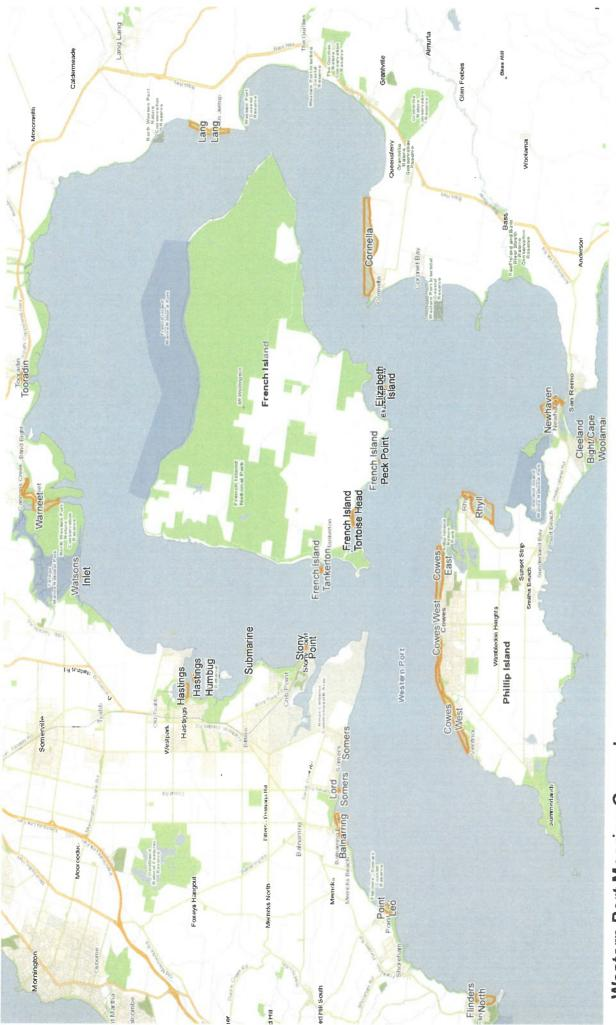
Please note that this document is broken into two parts for convenience. For further information on boundaries for Western Port, as well as information on Port Phillip, please refer to the Port Phillip link.

Mooring Grounds

- Local Port of Western Port



## Western Port Mooring Grounds

10/01/2019 Coordinate System: GCS WGS 1934 Datum WGS 1984





09/01/2019 Coordinate System: GCS WGS 1984 Datum: WGS 1984 100 of 149

<z

c.4

[.

VIBOUN

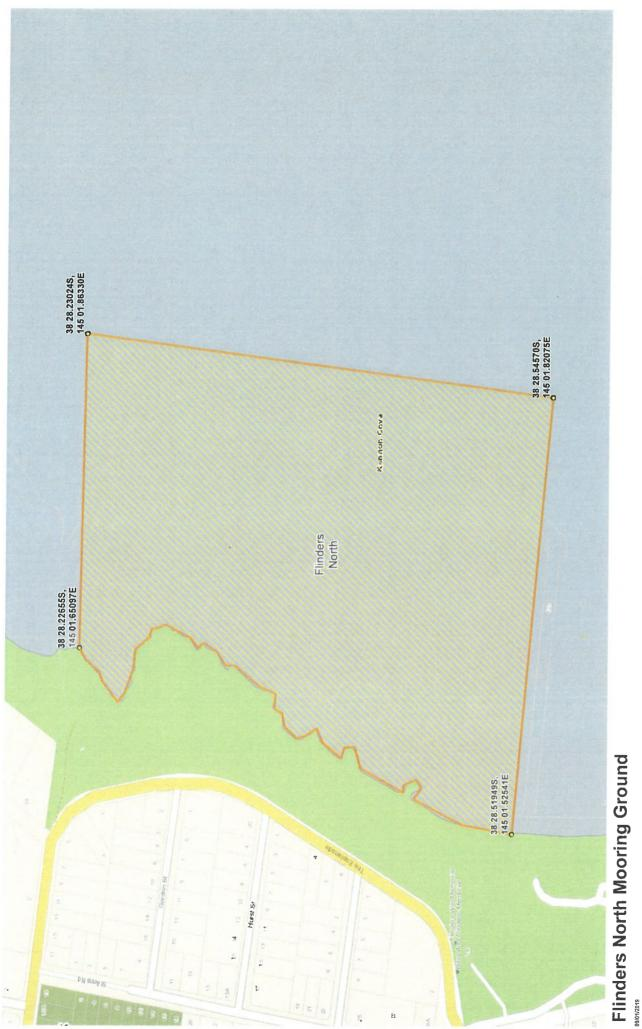
Parks were ten read



## Flinders South Mooring Ground

09/01/2019 Coordinale System: GCS WGS 1984 Datim: WGS 1984





Coordinate System: GCS WGS 1984 Datum: WGS 1984





## Flinders North Mooring Ground

09/01/2019 Coordinate System. GCS WGS 1984 Datum: WGS 1984





Coordinate System: GCS WGS 1984 Datum: WGS 1984



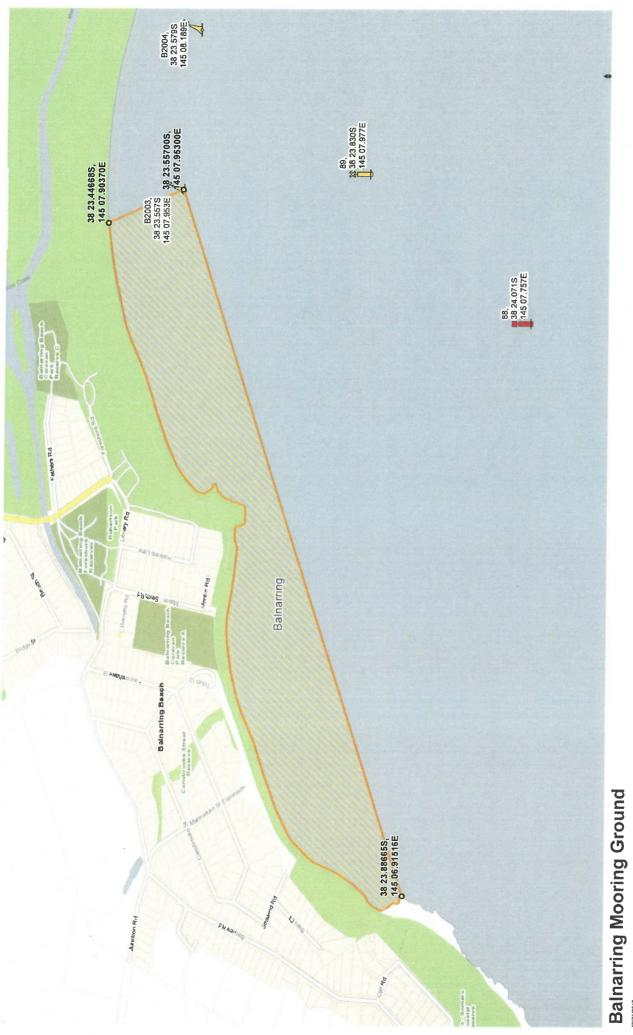
\$1171-121-2



#### Point Leo Mooring Ground

09/01/2019 Coordinate System: GCS WGS 1984 Datum: WGS 1984





09/01/2019 Coordinate System: GCS WGS 1984 Datum: WGS 1984





#### **Balnarring Mooring Ground**

09/01/2019 Coordinate System: GCS WGS 1984 Datum: WGS 1984





108 of 149

#### RATING Media Andre Andre

Decarities Paese Soften messary publication multi-Decarities and solvered proverts 51449 Decarities Matchine

**(Z** 

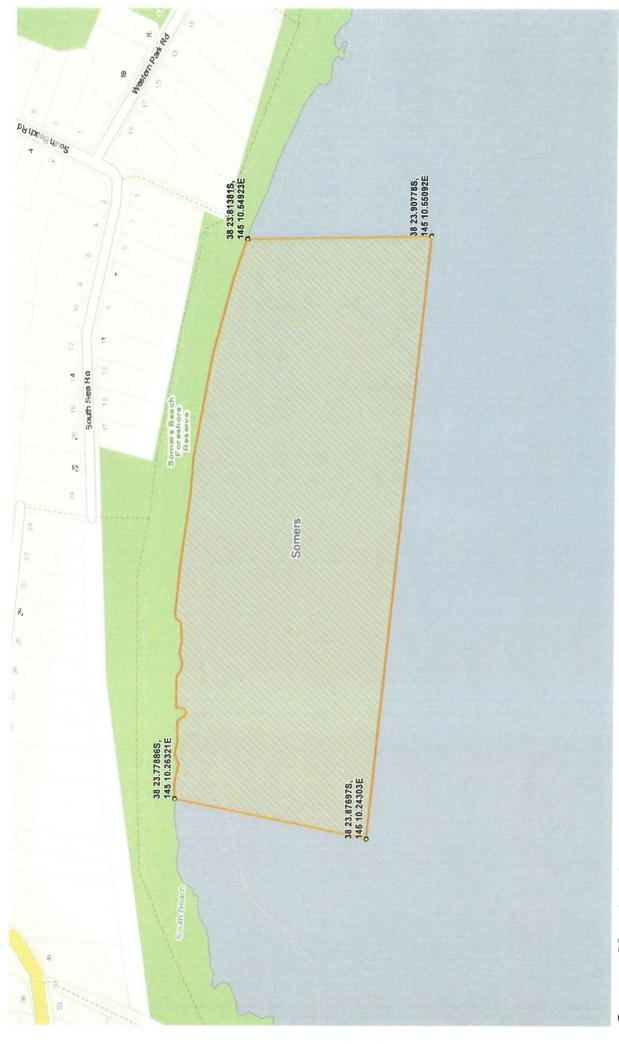


## Lord Somers Mooring Ground

09/01/2019 Coordinate System: GCS WGS 1984 Datum: WGS 1984



(2



#### Somers Mooring Ground

09/01/2019 Coordinate System: GCS WGS 1984 Datum: WGS 1984

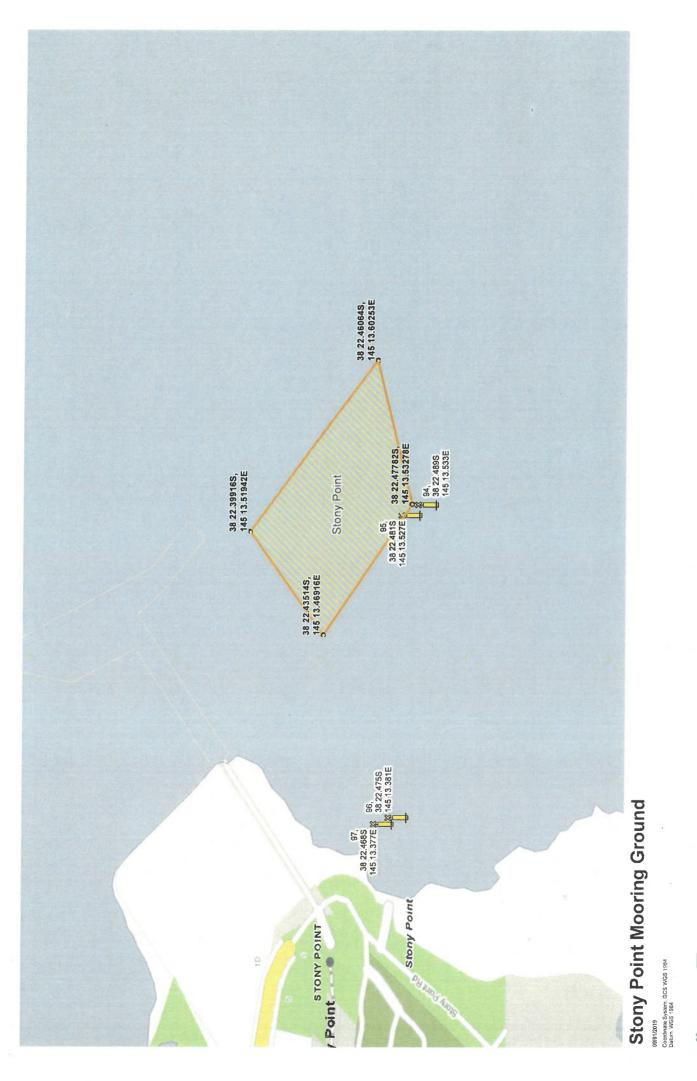




#### Somers Mooring Ground


09/01/2019 Coordinate System: GCS WGS 1984 Datum: WGS 1934

(z 100 ĥ Parks with with man



RAME MARK AND TO BELLE TO BELLE

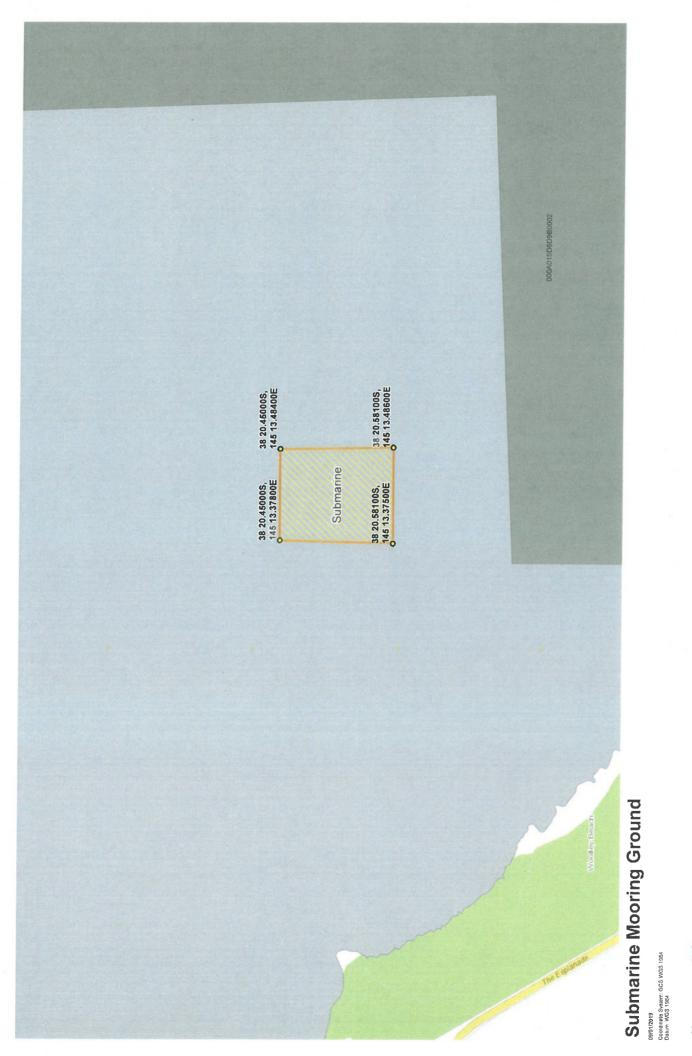
**(**2



### Stony Point Mooring Ground

09/01/2019 Coordinale System: GCS WGS 1984 Datum: WGS 1984






114 of 149

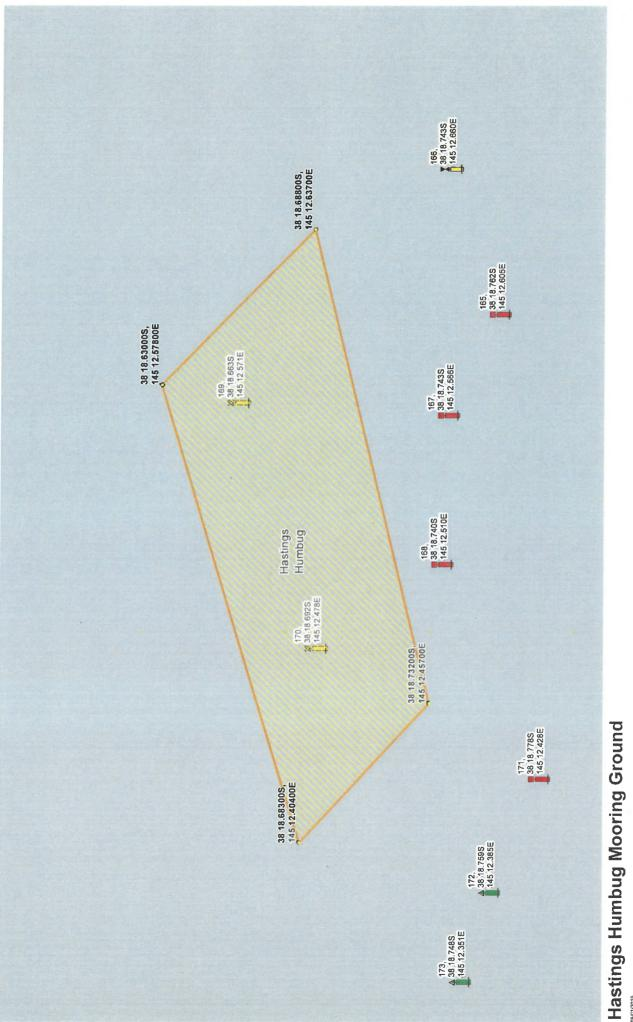
Manual Reality Among Among

(z



09/01/2019 Coordinate System. GCS WGS 1984 Datum WGS 1984





09/01//2019 Coordinate System: GCS WGS 1984 Datum: WGS 1984

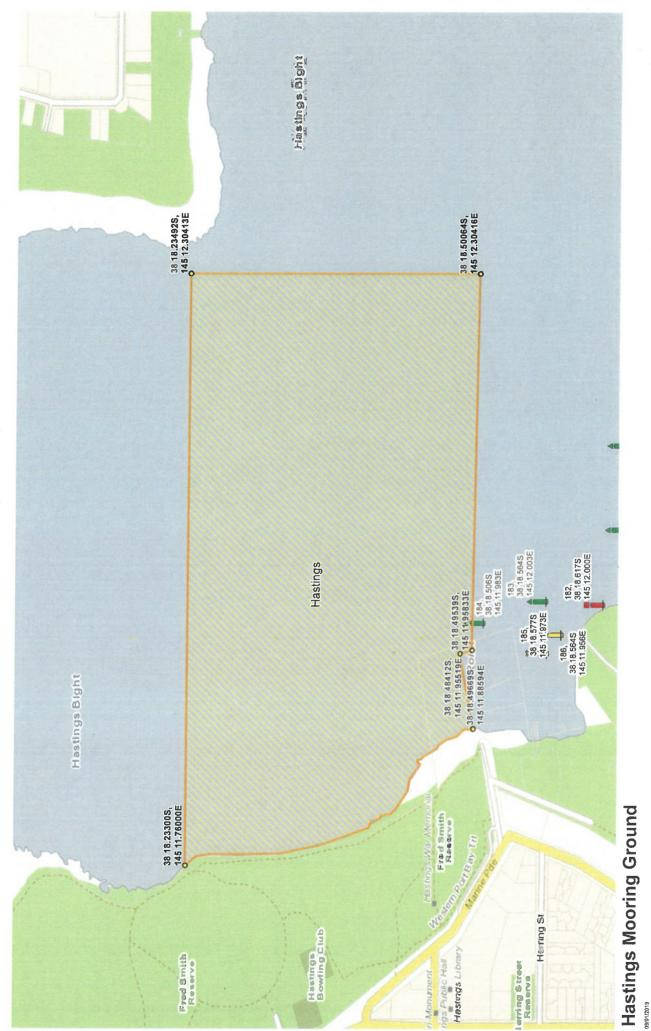
£



## Hastings Humbug Mooring Ground

08/01/2019 Coordinate System: GCS WGS 1984 Datum: WGS 1984





Coordinate System: GCS WGS 1984 Datum: WGS 1984 PARKS Intro- Month Annual Parks

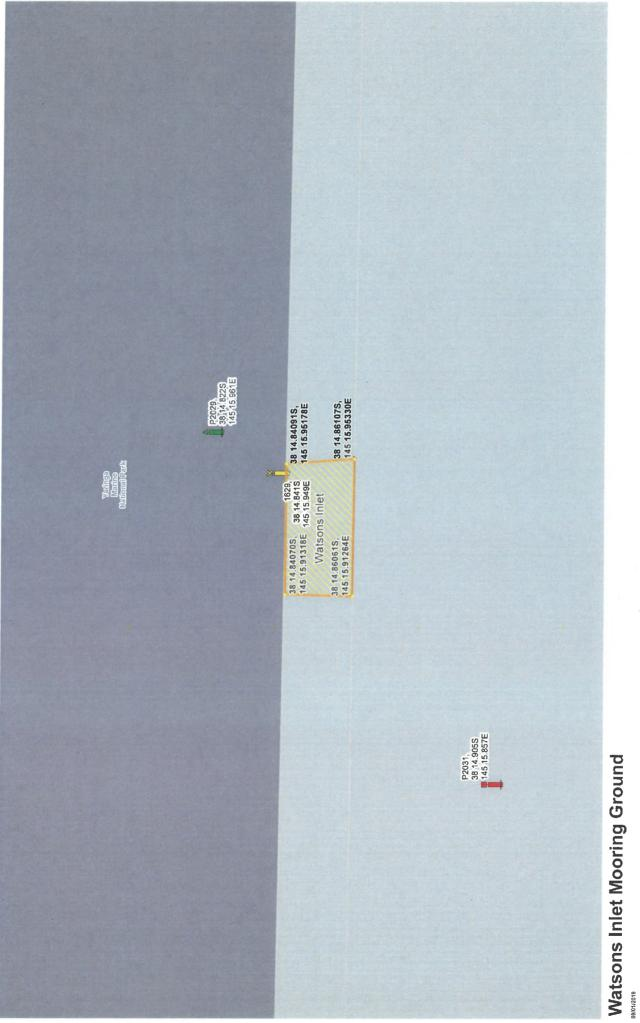
(z |



#### Hastings Mooring Ground

09/01/2019 Coordinate System: GCS WGS 1984 Datum: WGS 1984 RANS MARANA TOTAL

(2



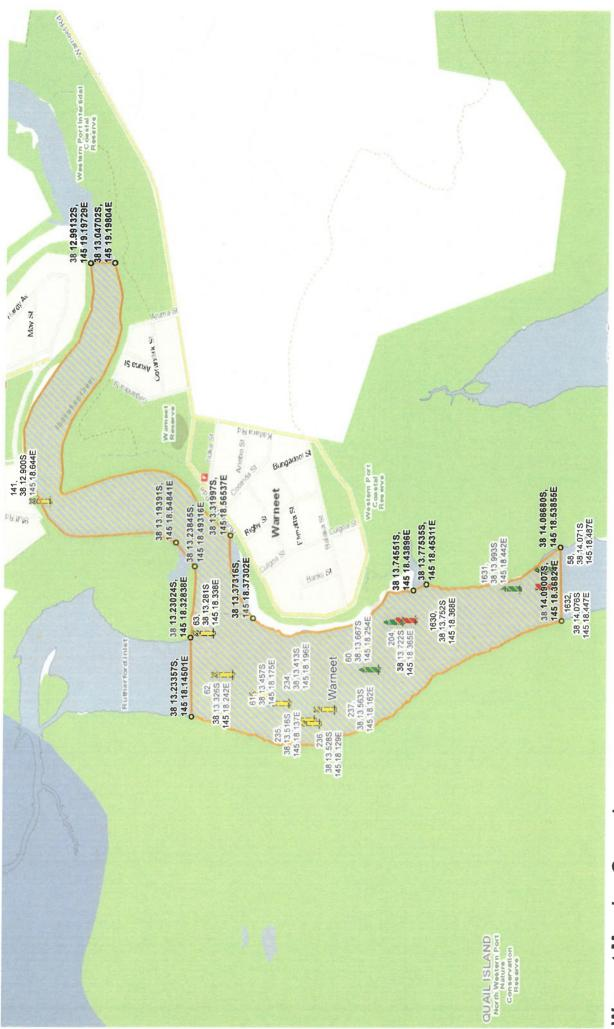
Coordinate System: GCS WGS 1984 Datum: WGS 1984





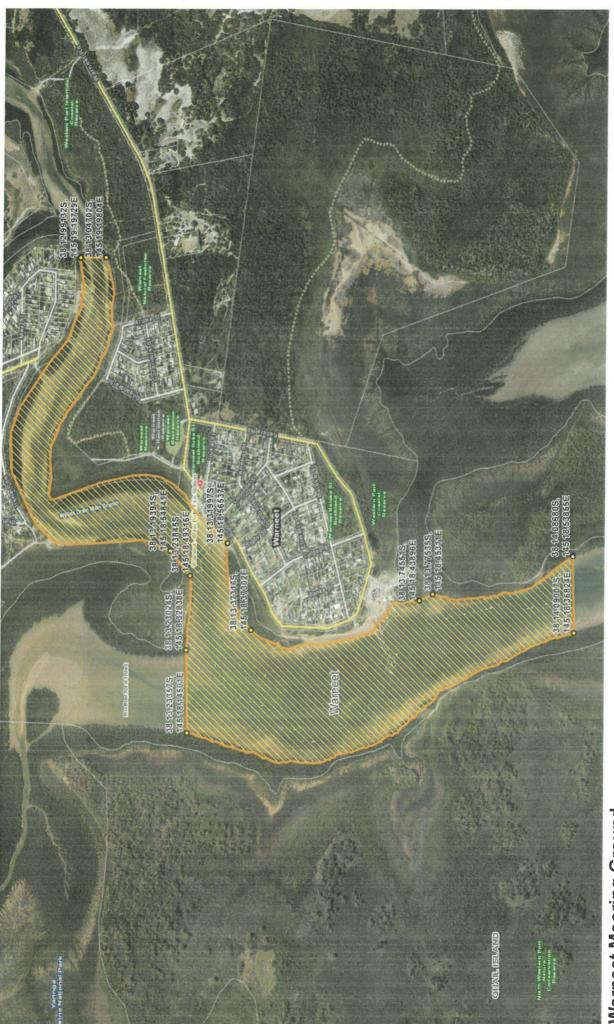
Parks water Parks Process

(z



#### Warneet Mooring Ground

09/01/2019 Coordinale System: GCS WGS 1984 Datum: WGS 1984



#### Warneet Mooring Ground

09/01/2019 Coordinate System: GCS WGS 1984 Datum: WGS 1984

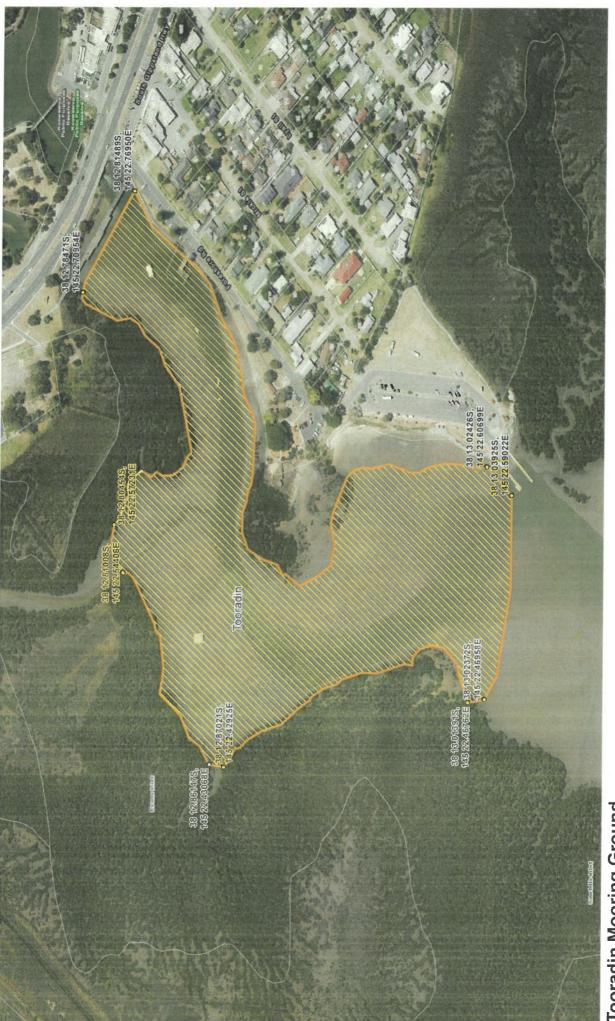




#### **Tooradin Mooring Ground**

09/01/2019 Coordinate System: GCS WGS 1984 Datum: WGS 1984

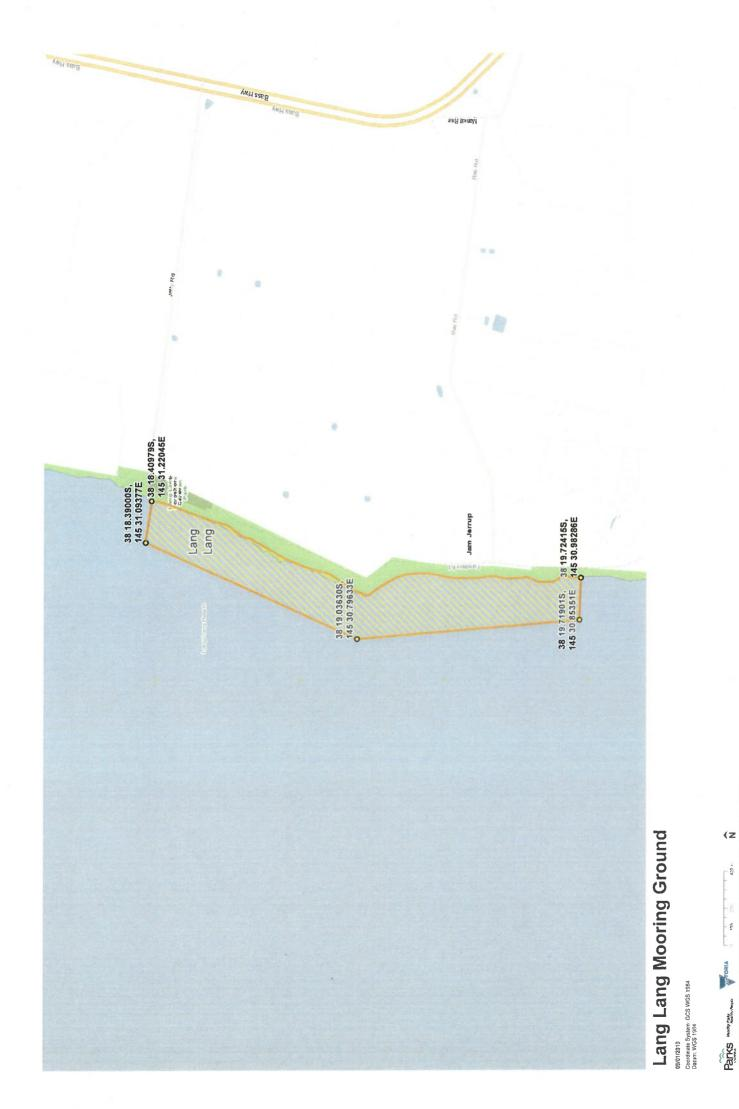




#### **Tooradin Mooring Ground**

09/01/2019 Coordinate System: GCS WGS 1994 Datum: WGS 1984







#### Lang Lang Mooring Ground

09/01/2019 Coordinate System. GCS WGS 1984 Datum: WGS 1984



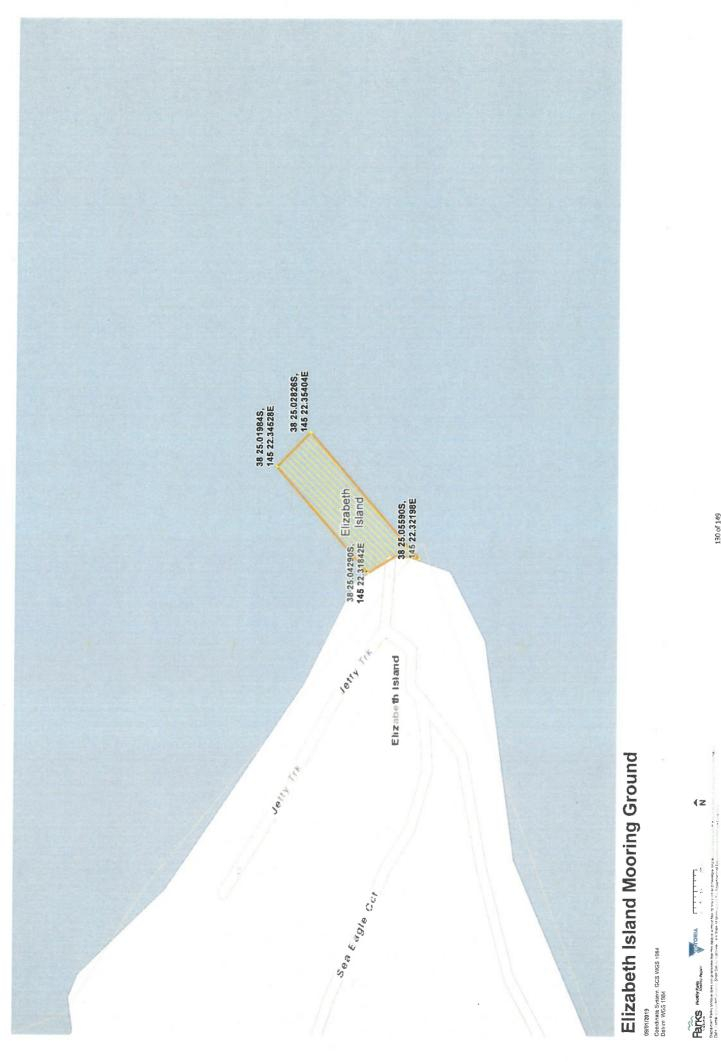




#### **Corinella Mooring Ground**

09/01/2019 Coordinate System: GCS WGS 1984 Datum: WGS 1984





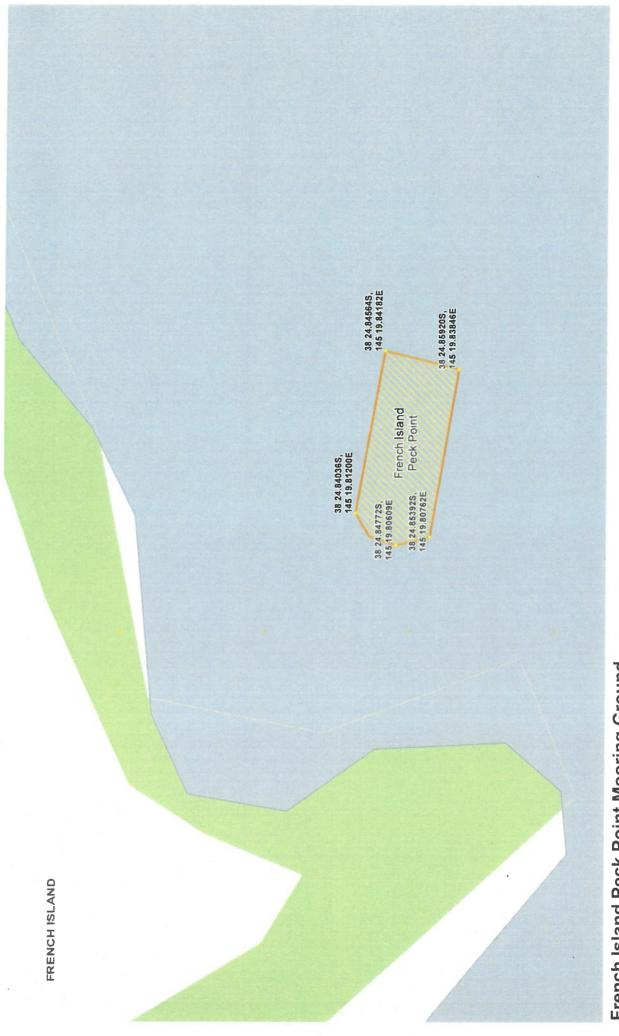


## **Elizabeth Island Mooring Ground**

09/01/2019 Coordinate System: GCS WGS 1984 Datum WGS 1984



۲>



# French Island Peck Point Mooring Ground

09/01/2019 Coordinate System: GCS WGS 1984 Datum: WGS 1984

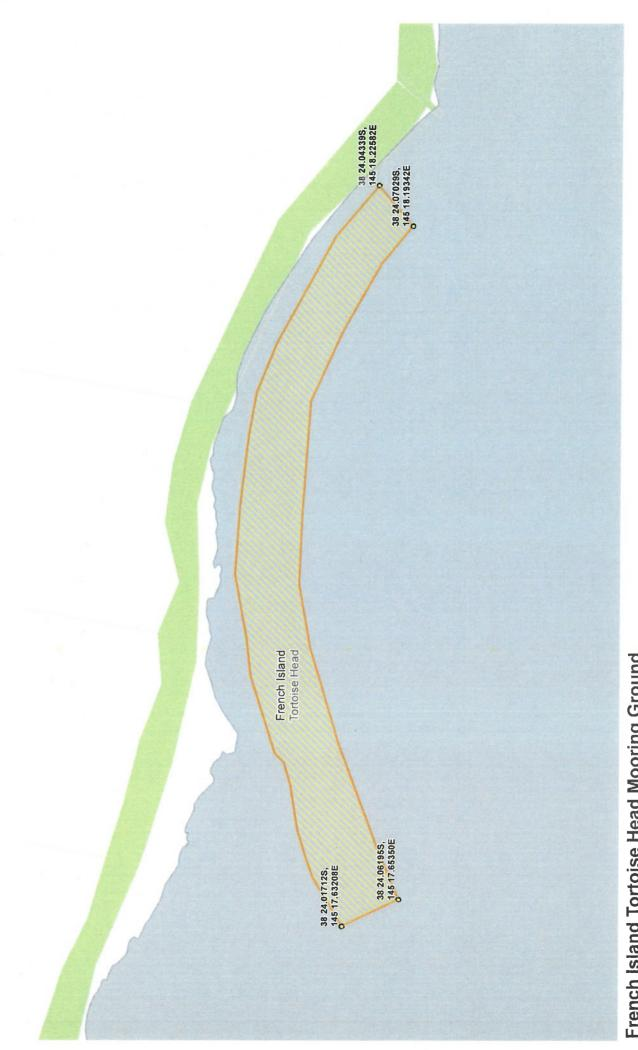




## French Island Peck Point Mooring Ground

09/01/2019 Coordinate System: GCS WGS 1984 Datum WGS 1984





# French Island Tortoise Head Mooring Ground

09/01/2019 Coordinate System: GCS WGS 1984 Datum: WGS 1984

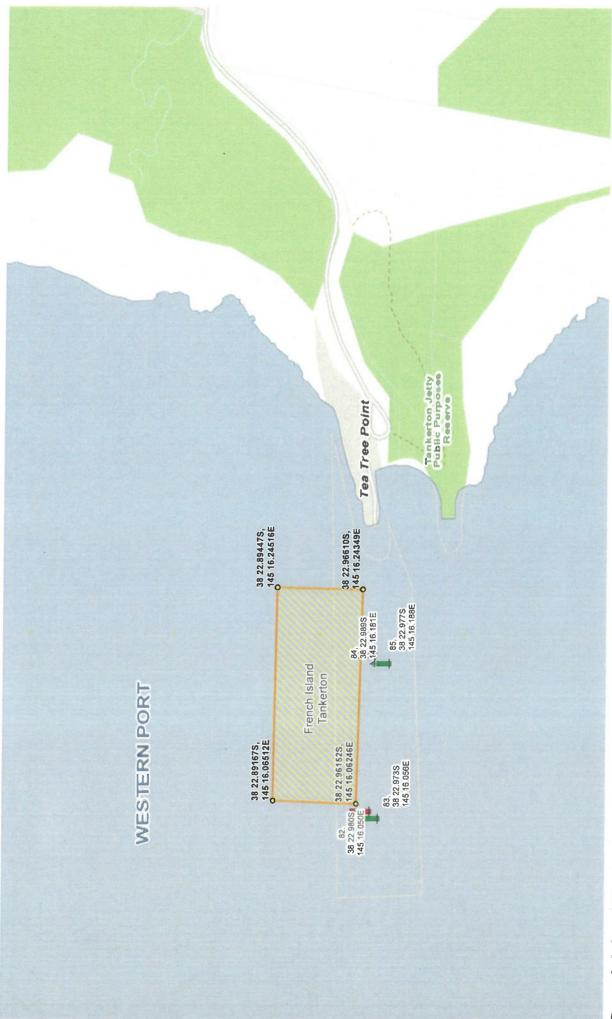
(z 101 38 56 



# French Island Tortoise Head Mooring Ground

09/01/2019 Coordinate System, GCS WGS 1984 Datum, WGS 1984






## French Island Tankerton Mooring Ground

Coordinate System: GCS WGS 1984 Datum WGS 1984

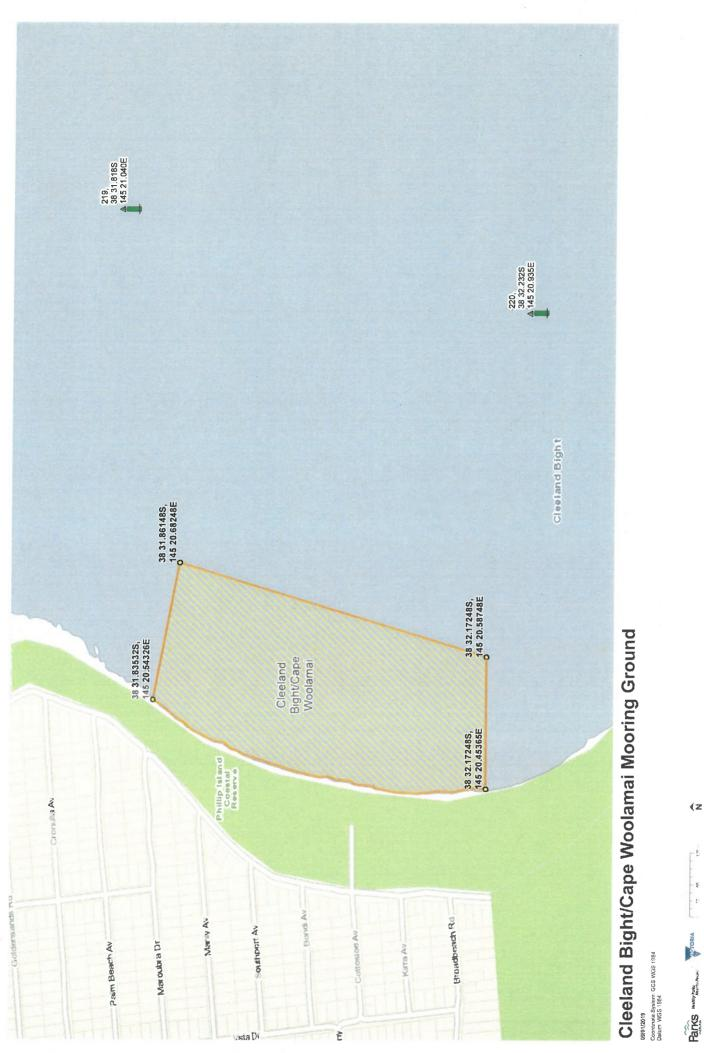




## French Island Tankerton Mooring Ground

09/01/2019 Coordinate System: GCS WGS 1994 Datum: WGS 1994







# Cleeland Bight/Cape Woolamai Mooring Ground

09/01/2019 Coordinate System: GCS WGS 1984 Datum: WGS 1984





Coordinate System. GCS WGS 1984 Datum: WGS 1984



## Newhaven Mooring Ground





### **Rhyll Mooring Ground**

Coordinate System: GCS WGS 1984 Datum: WGS 1984 09/01/2019





### Rhyll Mooring Ground Coordinate Statement CCS WOS 1984 Data Woss 1984







## **Cowes East Mooring Ground**

09/01/2019 Coordinate System: GCS WGS 1984 Datum: WGS 1984





146 of 149

150



09/01/2019 Coordinate System: GCS WGS 1984 Datum WGS 1984



### End of Mooring Grounds for the Local Port of Western Port

### End of set-aside determinations